PUNJAB MUNICIPAL SERVICES IMPROVEMENT PROJECT (PMSIP)

Environmental and Social Management Framework

Draft

March 2020

Prepared by

TABLE OF CONTENTS

EXECUTIVE SUMMARY	VII
CHAPTER 1: INTRODUCTION	1
1.1 Background 1.2 Purpose of the ESMF 1.3 Approach and Methodology	1
CHAPTER 2: PROJECT DESCRIPTION	3
 2.1 Project Components 2.2 Project Components and Impacts 2.3 Activity Details - Ludhiana 2.4 Activity Details - Amritsar 	4 7
CHAPTER 3: LEGAL AND REGULATORY FRAMEWORK	12
3.1 Indian National Regulations & Standards 3.2 The World Bank's Environment & Social Standards (ESS)	
CHAPTER 4: ENVIRONMENTAL AND SOCIAL BASELINE	29
 4.1 Ludhiana and Amritsar Cities 4.2 Land Use Character of Amritsar and Ludhiana 4.3 Environmental Baseline of Ludhiana 4.4 Environmental Baseline for Amritsar 	29 32
CHAPTER 5: ASSESSMENT OF POTENTIAL ENVIRONMENTAL AND SOCIAL RISKS & IMPACTS AND MITIGAT PLAN	
5.1 Environmental and Social Risks and impacts of PMSIP	43
CHAPTER 6: FRAMEWORK PROCEDURES FOR ENVIRONMENTAL AND SOCIAL MANAGEMENT	48
 6.1 Environmental and Social Management procedures	49 50 51 63 63
CHAPTER 7: INSTITUTIONAL ARRANGEMENT	68
7.1 Institutional Arrangement in project implementation 7.2 Key Institution Roles and Responsibilities 7.3 Training and Capacity development 7.4 Estimated Budget for Implementing the ESMF	68 70
CHAPTER 8: STAKEHOLDER ENGAGEMENT AND GREVIANCE REDRESSAL MECHANISM	72
 8.1 Objectives 8.2 Stakeholder Identification 8.3 Consultation and Participation 8.4 Outcome and Interpretation of Stakeholder Consultations (PIU)	72 74 74 75
ANNEX	81

ANNEX 1: SAMPLE ENVIRONMENTAL AND SOCIAL SCREENING FORM	81
ANNEX 2: GENERIC EIA TERMS OF REFERENCE	89
ANNEX 3: GENERIC WASTE MANAGEMENT PLAN (WMP)	92
ANNEX 4: APPLICABLE ENVIRONMENT STANDARDS OF GOI	93
ANNEX 5: LABOUR MANAGEMENT PROCEDURE	
ANNEX 6: TRAINING MODULE	
ANNEX 7: SAMPLE GRM FORM	
ANNEX 8: CONSULTATION DETAILS, STAKEHOLDERS ATTENDANCE SHEETS, MOM & PHOTOGRAPHS	105

List of Tables

List of Figures

Figure 2.1: Ward map of Ludhiana	10
Figure 4.1: Map showing the study area and participating cities of Ludhiana and Amritsar	41
Figure 7.2: Existing institutional arrangement for Amritsar	88
Figure 7.3: Existing institutional arrangement for Ludhiana	89
Figure 8.1: Grievance Redress Flowchart	98

ACRONYMS

ASC CPCB	Amritsar Smart City Central Pollution Control Board
ES	Environmental Social
ESIA	Environmental and Social Impact Assessment
ESMF	Environmental and Social Management Framework
ESMP	Environmental and Social Management Plan
ESS	Environmental Social Standard
GRM	Grievance Redress Mechanism
HFL	Highest Flood Level
IA	Implementing Agency
LMP	Labour Management Plan
LSC	Ludhiana Smart City
MC	Municipal Corporation
MCA	Municipal Corporation of Amritsar
MCL	Municipal Corporation Ludhiana
MoEF&CC	Ministry of Environment Forest & Climate Change
MoU	Memorandum of Understanding
OHSR	Over Head Service Reservoirs
PIU	Project Implementation Unit
PMIDC	Punjab Municipal Infrastructure Development Corporation
PMSIP	Punjab Municipal Services Improvement Project
PMC	Project Management Consultant
PMU	Project Management Unit
RPF	Resettlement Policy Framework
RAP	Resettlement Action Plan
SDG	Sustainable Development Goals
SEP	Stakeholder Engagement Plan
SPCP	State Pollution Control Board
TOR	Terms of Reference
WB	World Bank
WTP	Water Treatment Plant

EXECUTIVE SUMMARY

Introduction

There is a huge demand and supply gap in urban water supply in Amritsar and Ludhiana. The drinking water supply systems in the two cities are based on ground water only which is exhausting the supply. Further a significant number of samples have been found to be contaminated with toxic heavy metals. The Government of Punjab (GoP) is planning to implement a water supply improvement project in these two cities of Punjab and has sought assistance from the International Bank for Reconstruction and Development (IBRD, also commonly known, and referred hereafter to, as the "World Bank").

This Environmental and Social Management Framework (ESMF) has been developed for the project to guide the project implementers and other key stakeholders in assessing and addressing the environmental and social (E&S) risks arising from the project. As per the guiding principles of the ESMF, all projects funded by the World Bank require the borrowers to – (a) achieve compliance with all applicable federal/national, state and local laws and regulations related to environmental and social matters; and (b) meet the requirements of the Environmental and Social Standards (ESS) outlined in the World Bank's Environmental and Social Framework (ESF). The ESMF is the key E&S risk management tool used by borrowers to identify, assess, mitigate and report on project E&S risks, impacts and mitigation measures ant the effectiveness of their implementation.

This document is intended to serve as the ESMF for the Punjab Municipal Services Improvement Project (hereafter referred to as PMSIP).

Project Details

2.

PMSIP seeks to improve access and quality of piped water supply to the residents of the cities of Ludhiana and Amritsar. In addition, the project also aims to strengthen capacities and improve the performance of the two urban local bodies (ULBs) - the Municipal Corporation of Ludhiana (MCL) and the Municipal Corporation of Amritsar (MCA) – responsible for water supply services in the two cities. The Project Development Objective (PDO) is, "to strengthen urban water supply system to bridge the gap between demand & supply in the selected cities, Ludhiana & Amritsar."

PMSIP has three components:

- 1. Component 1: Strengthening urban service delivery systems
 - 1. Sub-Component 1a: Strengthening water service management
 - 2. Sub-Component 1b: Strengthening urban governance and finance systems
 - Component 2: Improving water supply infrastructure
- 3. Component 3: Project management

Under component 2, the project will invest in a water treatment plant and core infrastructure (main clear water tanks, transmission lines and overhead storage reservoirs (OHSRs) in both Amritsar and Ludhiana.¹

The Punjab Municipal Infrastructure Development Corporation (PMIDC) is the nodal agency responsible for the overall management of the project. The two urban local bodies, MCL and MCA will

¹ Distribution lines and household connections downstream to OHSRs are not included in the scope of this project. These may be considered under a follow-on operation.

implement the project in the cities of Ludhiana and Amritsar respectively and are the Project Implementing Units (PIUs) for the project.

E&S Risk Classification of PMSIP

While Components 1 and 3 of the project have limited or no E&S risks, Component 2 of the project involves major civil works such as intake water point development works, construction of water treatment plants (including pumping stations), laying of clean water transmission pipelines and construction of new Overhead Service Reservoirs (OHSRs) and repairs of existing OHSRs in both cities. Given the nature of the activities in Component 2 and their associated E&S impacts, PMSIP has been classified as a "substantial" for environmental impacts and risks and "high" for social impacts and risks.

The adverse environmental impacts related to Component 2 activities include: (i) sludge from the WTPs during operation phase; (ii) emission of dust, noise, debris, waste products during construction; and (iii) health and safety of workers and traffic disruption during construction of WTPs and OHSRs. All these adverse potential risks can be effectively prevented, mitigated, or minimized on-site in a predictable manner through good engineering design. Considering that the impacts are reversible, localized and temporary, the environmental risk of the project is considered as "Substantial.

With regards to social risks and impacts, acquisation of large private land parcels (40 and 50 acres of farm land is required in Amritsar and Ludihiana cities respectively) are anticipated in the project for construction of Water treatment Plants for both cities, with potential land and livelihood related impacts. In addition, civil works including road cutting/Right of Way (RoW) for laying the transmission lines through the dense-congested urban localities is likely to temporarily lead to economic displacement of street vendors, hawkers, roadside establishments with loss of income, apart from impacts on squatters and encroachers who occupy stretches of public land/RoW. High risk is also anticipated from labour influx (which has the potential to cause GBV and SEA/SH), downstream water imapcts/conflicts due to withdrawl of water from the canals, low implementation experience and capacility of client, and that the water transmission route which passes through congested and densely populated settlements, commercial areas. There are a number of slums, and temporary hawkers, encroachers, squatters whose means and livelihood will be impacted. The influx of labour is likely to affect safety of the communities and increase the potentials for GBV. Considering these facts the social risks is rated as "High."

Environmental and Social Baseline

The activities to be implemented by PMIDC under this component would be confined within the city area of Ludhiana and Amritsar. The activities would include major civil works. Both Amritsar and Ludhiana are located in flat landscapes and dominated by land uses converted to crop production and urbanization. As such, the project footprint does not include sites important for biodiversity conservation cultural heritage site. Both cities are densely populated with a significant number of urban and migrant poor people, people belonging to Scheduled Caste who will be considered as vulnerable. However, the potential affected people do not meet the definition of indigenous people or ethnic minority in the targeted areas. Detailed baseline environment of the Project area (covering biophysical and socioeconomic environment) will be collected and presented in the sub-project ESIAs.

Potential Environmental Risks and Impacts

The summary of impacts & risks is provided below:

1. Impact on air pollution and noise due to construction, burrowing, trenching, storage & stockpile of raw material & wastes, including hazardous types

- 2. Traffic congestion due to transportation of construction & other materials
- 3. pesticide use for agriculture upstream may impact water supply quality
- 4. Road safety & traffic, increased traffic near OHSR residential areas
- 5. Risk due to natural calamity like earthquake and flood
- 6. Waste generation from labour camps
- 7. Generation of WTP sludge during operation phase,

Potential Social Risks and Impacts

The nature of the project suggests that the following risks and impacts should be considered:

- 8. Intake source downstream water allocation impact; fisheries, irrigation.
- 9. Labour influx, impact on local community, gender-based violence, grievances, OHSR
- 10. Environmental health & safety issues.
- 11. Land acquisition for WTPs
- 12. Clear water main transmission line passing through city areas and across various land uses and settlements.
- Restriction on movement, livelihood & displacement of squatters, hawkers, etc, impact on livelihood, possible forced eviction; Impact on vulnerable groups including aged, women, BPL families & disabled
- 14. OHSR development, local community movement
- 15. Change in property values due to construction of OHSR
- 16. Possible restrictions on use of parks & other common use properties & resources
- 17. Possible impact on cultural assets due to earth work

Potential mitigation measures for environmental and social impacts have been provided in this ESMF.

Legal and Institutional Framework

In India, the Ministry of Environment, Forests and Climate Change (MoEFCC) is the apex administrative and regulatory body for (i) regulating and ensuring environmental protection; (ii) formulation of the environmental policy framework in the country; (iii) conservation of biological diversity and (iv) planning, promotion, co-ordination and overseeing the implementation of environmental and forestry programme. Several laws have been framed for protection of environment and for Occupational Health & Safety in India by the Central Government. The World Bank's ESF and ESSs are used to identify, avoid, and mitigate the potential negative environmental risks and impacts associated with projects funded by the bank and enhance the effectiveness of the positive impacts.

Procedure for Environmental and Social Management Plan (Framework ESMP)

Each subproject under the project shall be screened to determine the appropriate level of environmental and social impact assessment and management that would be needed. This will be done to ascertain the level of risk and which subproject will have environmental and/or social impacts that require mitigation measures as well as the appropriate project categorization. Subprojects with no material impacts will be cleared from an environmental and social perspective while those with risks and potential impacts shall be subjected to a more in-depth level of environmental and social assessment which will have to be reviewed and cleared by the Bank and approved by the implementing agencies before commencement of implementation.

Stakeholder Consultations

Stakeholder consultations have been be conducted at the City level to prepare this ESMF. Full details of consultation are provided in Chapter Seven. A stand-alone Stakeholder Engagement Plan will be

prepared for the Project to follow including a robust Grievance Redress Mechanism (GRM). The key concerns and suggestions of stakeholders include the following:

- There is interrupted water supply. Water supply pressure is low and current schemes have unreliable water lifting arrangements
- Proper height of the OHSR needs to be maintained so that flow of water at good pressure is available to households
- Availability & timing of water supply need to meet the requirements of the residents
- Measures need to be in place to ensure environmental safety and no tampering of the OHSR
- Maintenance of greenery around the OHSR will be good
- Some parks identified for OHSR are the only parks in the locality which many people visit for walks and recreation
- Debris from the vehicles used in the construction phase will cause dust pollution
- Location of the OHSR needs to be decided after consultation with residents and proper planning
- Daily work routine of area residents should not be hampered during the process of construction
- Some of the OHSRs are proposed in areas which are densely populated
- At some locations before initiating construction ownership of land needs to be ensuredwhether the city improvement trust owns it or the corporation
- During the construction phase, measures should be in place so that pipelines are not damaged by tampering or digging for other civil works
- Measures should be in place such that all inconveniences caused during the construction phase are remedied immediately
- Development and employment opportunities to local stakeholders by the project is important

Grievance Mechanism

The GRM will be structured to accommodate everyone from the public and private sectors to the general public. In addition, clear procedures will be established for complaints and made easily accessible to the public by way of public notices, and all other means of formal & informal process. The responsibility for implementation of the GRM will rest with PIU.

Disclosure

The ESMF has been prepared in accordance with the relevant National and State Regulations & guidelines. Copies of this ESMF, like other E&S instruments (such as ESIAs/ESMPs/Monthly, Quarterly, Annual Reports, etc) that would be prepared for this project and all its sub-projects will be disclosed and made available to the public by the PMU. The PMU will disclose the ESMF as required by the India regulations as well as the World Bank Disclosure Policy. PMU would also facilitate the disclosure of the document in the MoEFCC as well as in the participating cities. The ESMF will also be disclosed in the World Bank's external website.

Once site-specific subproject activities are determined, screening and other E&S instruments such as ESIAs/ESMPs that would be prepared for subprojects under the Project will be disclosed by PMIDC/MC in a similar manner as that of the ESMF.

Institutional Arrangement

The ES implementation will be responsibility of the Chief Engineer of the PMIDC, who will also be Project Director heading the Environmental & Social Management Unit (ESMU). PMIDC will have a Social, Environmental and Communication Cell (SEC) which will coordinate implementation of the ESMF. PMIDC will appoint a PMC for monitoring the contractor activities and implementation of

ESMF. The Contractor will report to the PMC (Project Management Consultant), who will in report to the PIU (MC level). The MC reports to the ESMU, which further reports to PMU/PMIDC. The PMC will need to have qualified specialists who will review the reports from the Design and Supervision Consultants and the Contractors on the implementation of the ESMF. The Design and Supervision Consultant will work in the zone to monitor the implementation of the ESMF by the contractor and report to the PMC. The Project Director and Deputy Director will be supported by Environmental Specialist, Social Development Specialist, EHS Officer and consultants, etc. The SEC and PMU will submit quarterly progress reports on Environmental and Social Compliances to GM (P&D). After reviewing it will be sent to World Bank.

CHAPTER 1: INTRODUCTION

1.1 Background

Water supply system in Amritsar and Ludhiana is not reliable and efficient. The Municipal Corporations in the two cities currently supply ground water from over 800 wells in Amritsar and over 1000 wells in Ludhiana using a combination of deep and shallow wells unevenly spread across the city. The wells are in the middle of urban habitation, some close to drains and informal solid waste dumps and are not protected. Water supply from the wells is limited to 12 hours per day in Amritsar and 10 hours per day in Ludhiana. The cost recovery is low with around 30 percent recovery from user charges due to flat tariffs and large-scale exemptions; and high levels of non-revenue water — in excess of 60 percent. Furthermore, reliance on ground water has led to a rapid decline in ground water levels (by 3 meters and 2.6 meters between 2014 and 2016 in Amritsar and Ludhiana respectively). As a result, Amritsar and Ludhiana are experiencing over-exploitation of ground water resources, excessive water supply resulting in water wastage and high-power charges, and large volumes of wastewater generation.

Water quality is a serious public health concern. Twenty seven percent of samples were observed to have more than double the permissible limit of Arsenic in Amritsar, while 75 percent of samples were observed to have more than acceptable limits of Aluminium and 60 percent of samples were observed to have more than acceptable limit of Magnesium in Ludhiana. Some samples also had traces of lead and other heavy metals. High arsenic levels may cause keratosis and hyperkeratosis in humans.

Within this context, the Punjab Municipal Services Improvement Project (PMSIP) aims to support strengthening of urban governance, finances and delivery of sustainable water services in the cities of Amritsar and Ludhiana. Detail Project Description is given under Chapter 2.

1.2 Purpose of the ESMF

The main purpose of the ESMF are to:

- 1. Provide tools and guidelines for risk categorization of all the sub-projects to be implemented under PMSIP for which detail information are not available at this stage;
- 2. Review of the potential and likely risks and impacts of the project activities and develop the environmental and social screening procedure of the sub-projects;
- 3. Mainstream all relevant environmental and social issues into the design and implementation of the sub-projects;
- 4. Specify appropriate roles and responsibilities, and outline the necessary reporting procedures for managing and monitoring environmental and social concerns related to subprojects; and
- 5. Determine the training and capacity building needed to successfully implement the provisions of the ESMF.

1.3 Approach and Methodology

This ESMF has been prepared for the whole PMSIP in accordance with all applicable World Bank Standards, Policies, Guidance Notes, IFC ESG Sector Guidelines, and the Indian, Punjab State & Local Govt. relevant regulations, acts, laws, standards and guidelines. A preliminary Environmental and Social Impact Assessment has been prepared for sub-projects that will be financed during the first

year of project implementation. The ESIA will be further strengthened to asses cumulative impacts from ongoing projects, planned projects, population growth and climate change, among others, on availability of water in Sirihind and Upper Bari Doab canals and their impacts on the water supply scheme, irrigation, and downstream water users and ecosystem.

The following approaches were applied:

- Desktop Study & Literature Review
 - Review Project documents and meeting/discussions with various stakeholders including PMIDC, LMC, AMC, PMC and World Bank;
 - o Review of available secondary baseline information; and
 - Review regulation and regulatory requirements including National, Local & World Bank.
- Data Collection
 - Reconnaissance field visits and initial scoping and screening to determine the key environmental and social parameters and aspects that are likely to be impacted by the Project activities; and
 - Data collection and analysis of environmental and social baseline pertaining to the study area.
- Stakeholder Consultations
 - Consultations were conducted with borrowers, beneficiaries/affected parties in the participating cities. Detailed information on stakeholder consultation is presented in Chapter Seven.

CHAPTER 2: PROJECT DESCRIPTION

2.1 Project Components

The PMSIP is part of a series of programmatic interventions to improve urban service delivery, with a focus on water supply, in Amritsar and Ludhiana. It is preceded by the state level DPL and will be potentially succeeded by a PforR focused on results in improved municipal governance, finance, water distribution and service delivery to households. With Technical Assistance (TA) from the World Bank pre-feasibility reports were prepared for both cities in 2015 and updated in 2019, which proposed the need to migrate from rapidly depleting² and contaminated decentralized ground water sources to a centralized treated surface water source. The PMISP is expected to cost US\$277 million, of which the IBRD share is 70 percent and the GoP share is 30 percent. The Project has the following three components:

COMPONENT 1: STRENGTHENING URBAN SERVICE DELIVERY SYSTEMS (IBRD: US\$5.18 million; GoP: US\$2.22 million): This component will finance technical assistance, training, equipment and studies to make AMC and LMC more financially sustainable, administratively efficient, technically capable and institutionally accountable. It will also finance the establishment and operationalization of water and wastewater utilities in both cities. The subcomponents are as follows:

1. Subcomponent 1a: Strengthening water service management

- 1. <u>Establishment of water and wastewater utilities in Amritsar and Ludhiana MCs</u>, including setting up a professionally managed and professionally autonomous water and wastewater utilities in both cities with legal, administrative, financial and technical powers to develop infrastructure and provide services, collect tariff, recruit private sector for service provision, engage with water and wastewater consumers, among other activities and remain accountable to consumers and MCs.
- 2. <u>Technical assistance to strengthen capacities of water and wastewater utilities</u> with respect to organizational structure and staffing; accountability and transparency rules and systems; and revenue models and financial sustainability (tariffs, subsidies, capital investment and asset management).
- 3. <u>Communication campaigns</u> to strengthen citizen engagement and support behavior change as part of water demand management in participating cities.
- **2.Subcomponent 1b: Strengthening urban governance and finance systems:** This sub-component will strengthen the systems and capacities of AMC and LMC in several priority areas that enhance their capabilities in urban management and service delivery. This will include but is not limited to:
 - 1. own source revenue enhancement;
 - 2. public expenditure management (PEM) and financial management (PFM) improvements;
 - 3. Asset Management Planning (AMP) and Capital Investment Planning (CIP) capabilities;
 - 4. organizational changes, including streamlining internal systems and processes, staffing and skilling;
 - 5. adoption of e-governance systems and practices; and
 - 6. social accountability and citizen outreach improvements.

² According to the Central Water Board, Government of India. Water level is depleting about 0.5-1.0m/year in Amritsar and XX in Ludhiana

COMPONENT 2: IMPROVING WATER SUPPLY INFRASTRUCTURE (IBRD: USD\$183.4 million; GoP: USD\$78.6 million): This component will finance raw water systems, water treatment plants (WTP, 440 MLD in Amritsar and 580 MLD in Ludhiana), clear water pumping systems, transmission lines and overhead reservoirs (OHSRs) in both cities.³ Investments in water supply infrastructure will allow the cities to shift from contaminated ground water to treated surface water supply. Raw water drawn from canals will be pumped to WTPs for treatment and treated water will be collected in clear water tanks and pumped to local OHSRs through transmission networks. Infrastructure development and maintenance, and water operations will be undertaken through a private operator under a performance-based design-build-operate-transfer (DBOT) contract with a 15 percent deferred payment arrangement.

COMPONENT 3: PROJECT MANAGEMENT (IBRD: USD\$ 5.33 million; GoP: USD\$2.27 million): This component will support various project management activities, including but not limited to:

- **1.** operations of the Project Management Unit (PMU) in the PMIDC and Project Implementation Units (PIUs) in the two MCs;
- 2. communications and public outreach activities in the two MCs and at the state level;
- 3. social and environmental safeguards management and fiduciary management in the two MCs;
- 4. monitoring and evaluation activities; and
- 5. technical and other studies.

2.2 Project Components and Impacts

As part of the ESMF development, the potential impacts of each PMSIP component were assessed. The results of assessment on the potential impacts are presented in Table 2.1

Component Component 1	Subcomponent/ Activities	Potential Environmental and Social Risks and Impacts	Inclusion in ESMF
STRENGTHENING URBAN SERVICE DELIVERY SYSTEMS	management	activities under component 1. This component will positively contribute to more sustainable management of water supply and wastewater that can result in improved	Adequate human resources, E&S policies and financial resources to implement E&S mitigation measures. The policies developed and human resources trained will contribute to managing E&S risks in such a manner that will be materially consistent with the ESF beyond the project period.

Table 2.1: Component wise potential impact evaluation

3 Distribution lines and household connections are not included in the scope of the PUGWSIP. These may be considered under a follow-on operation.

Component	Subcomponent/ Activities	Potential Environmental and Social Risks and Impacts	Inclu	ision in ESMF
	finance systems			
Component 2				
IMPROVING WATER ⁴ SUPPLY INFRASTRUCTURE	Diversion of surface water from canals to Water Treatment Plants (WTPs) Construction of WTPs Construction of pumping stations to pump water from canals to WTP and from WTP to OSTs Construction of OST Laying distribution lines between water WTP and OSTs	Component 2 involved E&S risks and will have potential environmental and social impacts because of construction activities. Potential Impacts include, among others, sludges from WTPs, deterioration of water quality because of erosion and sedimentation, air pollution, noise, traffic / mobility / access, occupational & community health, labor influx, gender-based violence (GBV), involuntary resettlement & livelihood impacts; impacts of land acquisition, impacts to ecology and physical cultural resources.	1. 2. 3.	Initial screening of sub-project activity proposal and environmental and social management ESIA, ESMP, RPF, LMP, SEP Development, as appropriate for each project Individual Env & Soc Screening and evaluation for each OSR
component 3				

⁴ Distribution lines and household connections are not included in the scope of the PMISP. These may be considered under a follow-on operation.

Component	Subcomponent/ Activities	Potential Environmental and Social Risks and Impacts	Inclusion in ESMF
PROJECT MANAGEMENT	activities including – project coordination,	or social risks or impacts are	Adequate E&S staff and resources will be a part of the PMU and PIUs to implement the ESMF

Assessment of the potential impacts indicates that only COMPONENT 2 will have potential environmental and social risks and impacts. The World Bank environmental and social standards that are applicable for PMSIP are: (i) ESS 1 Assessment and Management of Environmental & Social Risks and Impacts, (ii) ESS 2 Labor and Working Conditions, (iii) ESS 3 Resource Efficiency and Pollution Prevention and Management, (iv) ESS 4 Community Health and Safety, (v) ESS 5 Land Acquisition, Restrictions on Land Use and Involuntary Resettlement, (vi) ESS 8 Cultural Heritage and (vii) ESS 10 Stakeholder Engagement and Information Disclosure .

Based on the assessment of potential environmental and social impacts, and with reference to the relevant World Bank ESS, this ESMF is developed to provide operational guidance that must be followed by project implementation agency & stakeholders.

This ESMF covers procedures for environmental and social management for the implementation of activities of Component 2 Water Supply Infrastructure Improvement (screening process, preparation of environmental and social assessment document and development of mitigation and action plans).

2.3 Activity Details - Ludhiana

The strategy for improving the water services is primarily to undertake treatment of surface water and pumping the treated water to different neighbourhoods in the city to deliver at the local service reservoirs connected through a complex transmission network and then distributing the stored water through a network of distribution and delivered into the houses through individual property service connections.

The water supply network of Ludhiana city is given in Figure 2.1 below.

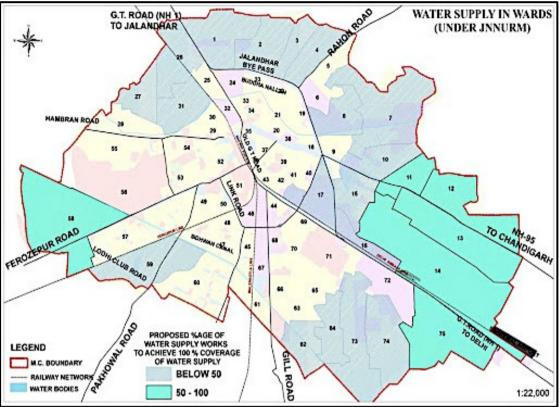


Figure 2.1: Water Network map of Ludhiana

Infrastructure Components

Intake Source:

The city corporation assisted by the Smart City Company, had been working on the proposed project. The city had initially proposed the Sidwan Canal which flows through the city as the the intake point for raw water. But based on a detailed feasability study, the Sirhind Canal system, which is about 150 years old, was identified as the raw water intake source.

The Sirhind Canal, which offtakes from Ropar Headworks on the Sutlej River has an authorized capacity of 12620 cusecs and length of 59.44km with a cultivable command area of 13.59 lac hectares. Expected abstraction of water allocation being requested is 7 % of canal capacity. As such, the new water system will draw water from the Sirhind Canal (at the tail point). The total length of the canal along with its distributaries is 6,115 km. Its main branches are the Patiala, Abohar, Bhatinda, Kotla and Ghaggar. It irrigates about 7 lakh hectares in Patiala, Sangrur, Bhatinda, Ludhiana and Ferozepur districts. The Kotla and the Ghaggar branches provide irrigation to Hissar, Sirsa and Fatehabad districts in the adjoining State of Haryana. It also provides irrigation to Ferozepur, Faridkot and Muktsar districts in Punjab and to some parts of Rajasthan.

The raw water is proposed be drawn from the canal through a new diversion works to be constructed by the canal authorities and a lumpsum provision of about Rs.30 crores (4.23 Million USD) is proposed towards this purpose. For ensuring sustainability of the source, the following immediate actions are needed to be taken up by the Ludhiana City Corporation.

- 1. Provision of continuous supply of 300 cusecs of raw water from Sirhind canal near Rampur village all through the year
- 2. Annual allocation for 86805 cusec from the canal for purpose of providing drinking water to the Ludhiana resident population

3. Planned canal maintenance that does not result in closure of canal for more than 2 days at any given point of time.

Water Treatment Plant (WTP)

A conventional water treatment plant of capacity 580mld (ultimate Demand of year 2055) is proposed on 20 hectares of land preferably close to the canal which has yet to be identified and acquired by MCL. The raw water tapping point is planned to be close to WTP which is designed to be a conventional treatment system comprising of aeration, coagulation, flocculation, sedimentation, rapid gravity filtration and chlorination for disinfection including necessary PLC controls for plant operations connected to a SCADA system. A total capacity of about 8200kw pumping systems are proposed for raw water and treated water pumping with full electronic controls to enable remote operations.

Table 2.2:	Estimated	Capacity
------------	-----------	----------

S.No	Description	Scope	Unit
1	Raw water Storage cum pre-settling tank	10,94,100	Cum
2	Raw water collection tank	20,400	Cum
3	Raw water pumping station	1,000	Sqm
4	WTP + Boundary Wall + Staff Quarters	580	mld
5	Treated water collection tank	39,300	Cum
6	Treated water pumping station North	500	Cum
7	Treated water pumping station South	600	Cum

The hydraulic design of the scheme is done by dividing Ludhiana city into North and South zones separated by the railway line. The service reservoirs are fed by separate transmission pipeline networks of about 165Km length of varying diameters covering both north and south zones. Mild Steel (MS) pipes with internal and external lining against corrosion are proposed for sizes 1000mm to 1600mm and Ductile Iron Pipes of K9 Class are proposed for sizes 900mm and below. The transmission system delivers the treated water into service reservoirs of 1ml to 2ml capacities with 20m – 25m staging height. The North zone comprises of 58 service reservoirs and the South zone has 74 reservoirs. Necessary flow and pressure monitoring instrumentation including remote operations of reservoir inlets and outlets connected to centralised SCADA system are also proposed.

				North		South		Total	
Sl No	ESR details	ESR Capacity	Number	Capacity	Number	Capacity	Number	Capacity	
		ML	Nos.	ML	Nos.	ML	Nos.	ML	
1	Existing ESR	0.46	12	5.5	5	2.3	17	7.7	
2	Existing ESR	0.91	8	7.3	24	21.8	32	29.1	
3	Existing ESR	1.82	-	-	1	1.8	1	1.8	
	Subtotal		20	12.7	30	25.9	50	38.6	
4	Proposed ESR	1.00	8	8.0	8	8.0	16	16.0	
5	Proposed ESR	1.50	20	30.0	20	30.0	40	60.0	
6	Proposed ESR	2.00	6	12.0	13	26.0	19	38.0	
	Subtotal		34	50.0	41	64.0	75	114.0	
	Total		54	62.7	71	89.9	125	152.6	

Table 2.3: Details of Service Reservoirs

Water Production Works : A raw water collection cum pre-settling tank is proposed with 2 days storage capacity. Although it is difficult to accommodate the collection tank within the proposed 50 acre land, but it is suggested the canal reach upstream of the extraction point also can be utilitized for this purpose with a proper proactive planning of canal maintenance.

Pumping Machinery: 24-hour pumping is envisaged and the following pumping machinery is. It is suggested that of the (4 + 6=10) working pumps for treated water for North and South, 2 pumps each may be installed with variable frequency drives (VFD)s to facilitate ease of meeting the diurnal or seasonal demand variations and the balance pumps can be of fixed speed type.

Transmission Pipeline network System: the treated water from WTP will be pumped directly to service reservoirs through 165 km of pipeline.

Over Head Service Reservoir : Existing service reservoirs with a total capacity of 51600 Cum in the city including new reservoirs executed recently under the AMRUT program. The city corporation has hired a structural consultant to undertake condition assessment of the existing tanks and the work is still in progress. The service storage requirement is to be assessed based on mass-balance analysis which is based on consumption pattern at the customer end.

2.4 Activity Details - Amritsar

The ward map of Amritsar city is given in Figure 2.2 below

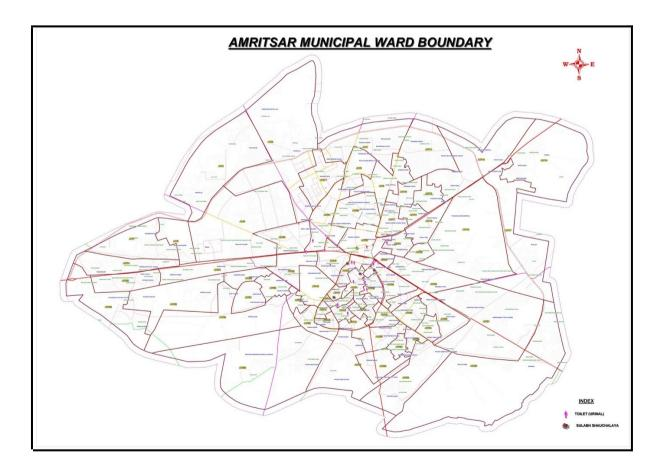


Figure 2.2: Ward map of Amritsar

Intake Source:

The Upper Bari Doab Canal (UBDC) which has a cultivable command area of 5.73 lakh hectares is proposed as the source of water supply. The irrigation department has provided a No Objection Certificate (NOC) to abstract a continuous supply of 200 cusecs (<10% of canal capacity) of raw water from UBDC canal near Vallah village; within the city limits for this project. The UBDC system was remodelled during 2001-2005, to ensure full utilization of stored waters of river Ravias a result of commissioning of Ranjit Sagar Dam in the year 2000. The Madhopur barrage is constructed for water diversion to four main canals which branch off from it. Main water abstraction in the system below Modhopur barrage water is diverted into 2 main canals, Upper Bari Doaba Canal (UBDC) and Hydel Canal. UBDC is further bifurcated into (i) Ravi - Beas-Link Canal and Main line. The UBDC presently, has an authorized discharge of 9000 Cs. Seven main branch canals off take from UBDC with 247 distributaries and minor branch canals.

Water Treatment Plant:

A water treatment plant of 431mld is proposed at a 40acre land identified by the city and close to the UBDC canal. The plant is proposed with conventional treatment system comprising of aeration, coagulation, flocculation, sedimentation, rapid gravity filtration and chlorination for disinfection including necessary PLC controls for plant operations connected to a SCADA system. A total capacity of about 6000kw pumping systems are proposed for raw water and treated water pumping with full electronic controls to enable remote operations.

S.No	Description	Scope	Unit
1	Raw water Storage cum pre-settling tank	916,000	Cum
2	Raw water collection tank	8,100	Cum
3	Raw water pumping station	650	Sqm
4	WTP + Boundary Wall + Staff Quarters	440	Mld
5	Treated water collection tank	18,333	Cum
6	Treated water pumping station North	520	Sqm

Table 2.4: Water supply capacity

The hydraulic design of the treated water transmission scheme is done by dividing the city into North and South zones separated by the railway line. The service reservoirs are fed by separate transmission pipeline networks of about 119Km length of varying diameters. The North zone comprises of 57 service reservoirs and the South zone has 60 reservoirs. Necessary flow and pressure monitoring instrumentation including remote operations of reservoir inlets and outlets connected to centralised SCADA system are also proposed.

S No			North		South		Total	
	ESR details	ESR details ESR	Total	Total	Total	Total	Total	Total
		Capacity	Nos.	Capacity	Nos.	Capacity	Nos.	Capacit
		ML	Nos.	ML	Nos.	ML	Nos.	ML
1	Existing ESR	0.45	16	7.2	15	6.8	31	14.0
2	Existing ESR	0.91	10	9.1	9	8.2	19	17.3
	Subtotal		26	16.3	24	14.9	50	31.2

Table 2.5: Amritsar Proposed Service Reservoirs

3	Proposed ESR	1	8	8.0	10	10.0	18	18.0
4	Proposed ESR	1.5	6	9.0	11	16.5	17	25.5
5	Proposed ESR	2	10	20.0	12	24.0	22	44.0
	Subtotal		24	37.0	33	50.5	57	87.5
	Total		50	53.3	57	65.4	107	118.7

CHAPTER 3: LEGAL AND REGULATORY FRAMEWORK

This Chapter outlines and provides a review of existing policies, legislations and regulations. It identifies the requirements that guide the implementation of the ESMF in addition to an assessment of the institutional framework for the implementation of the sub-projects.

There are several relevant Indian Acts and Regulations that are relevant to this project. Also, as this Project is being financed by the World Bank, its guidelines are paramount and are discussed. There must be harmony between both sets of frameworks, but should there be any discrepancies between these, the guidelines of the World Bank shall supersede those of the country.

3.1 Indian National Regulations & Standards

In India, the Ministry of Environment, Forests and Climate Change (MoEFCC) is the apex administrative and regulatory body for (i) regulating and ensuring environmental protection; (ii) formulation of the environmental policy framework in the country; (iii) conservation of biological diversity and (iv) planning, promotion, co-ordination and overseeing the implementation of environmental and forestry programme. Several laws have been framed for protection of environment and for Occupational Health & Safety in India by the Central Government. The relevant regulation pertaining to the project activity has been discussed as under. The compliance to all environmental, health, safety and social regulation have been presented in Table 3.1.

Table 3.1: Applicable Environmental, Health, Safety and Social Regulation

S.N. 1	Act/Law The Air (Prevention & Control of Pollution) Act 1981	Agency Responsible State Pollution Control Board (SPCB)	Key provisions and purpose Development of water supply project falls under white	Relevance to Project Water Supply Project is exempted to obtain CTO/CTE.
2	The Water (Prevention & Control of Pollution) Act 1974		Development of water supply project falls under white	Water Supply Project is exempted to obtain CTO/CTE.
3	Forests (Conservation) Act, 1980 and Rules 1981	Forest Department		Not Applicable As reported, no forest land is involved for the development of this project.
4	Environmental Impact Assessment (EIA) Notification 2006 & and subsequent amendments including Draft Notification March 2020	MoEFCC		
5	Environment (Protection) Seventh Amendment Rules 2009	CPCB	Ambient air quality monitoring has to be carried out and the concentration limits for the air quality parameters should be in compliance with NAAQS 2009. Activities in the project especially during construction should not result in exceeding National Ambient Air Quality Standards (NAAQS) for ambient concentrations of air pollutants (such as particulate matter). If violation of the Rules takes place then the penalty will be decided on the basis of the parent Air Act 1981.	emission is expected from the project construction phase
6	Noise (Regulation and Control) Rules 2000 amended in 2010	SPCB	The Rules stipulate ambient noise limits during day time and night time for industrial, commercial, residential and	Applicable since minor to moderate noise emission is expected from project activity during construction phase

S.N.	Act/Law	Agency Responsible	Key provisions and purpose ecologically sensitive areas. The rules apply both during the construction and operation of the project. Violation of the standards for assessing the noise quality due to the project will lead to penalty as under the EP Act 1986.	Relevance to Project
7	Hazardous Waste (Management, Handling and Trans-boundary Movement) Rules 2008 Hazardous and Other Wastes (Management and Trans boundary Movement) Amendment Rules, 2016.	SPCB	These Rules outline the responsibilities of the generator, transporter and recycler/re-processor of the hazardous wastes for handling and management in a manner that is safe and environmentally sound. Project proponent need to obtain consent from State Pollution Control Board for generation and storage of hazardous waste like transformer oil, etc. irrespective of quantity of waste. As per the law the occupier and the operator of the facility should be liable to pay financial penalties as levied for any violation of the provisions under these rules by the State Pollution	Applicable during construction phase. During the construction, wastes and used oils, will be generated. The operation phase of the project will result in generation of some quantities of hazardous waste, mostly in the form of waste/used oil from WTP operation. Project developer needs to obtain consent from Punjab SPCB for storage of transformer oil, if required. All the hazardous waste generated due to the project should be stored and disposed as per the requirements of the Hazardous Waste (Management, Handling and Trans-boundary Movement) Rules, 2008/ Hazardous and Other Wastes (Management and Trans boundary Movement) Amendment Rules, 2016. Storage on a paved surface in a designated area with adequate secondary containment, with adequate labelling and before it is disposed to an SPCB approved vendor.
8	Environment (Protection Second Amendment Rules 2002) MoEFCC	The DG sets installed during construction should comply with maximum permissible noise levels and noise control measures for diesel generators up to 1000 KVA capacity as specified in the Act.	The power requirement during construction phase if met through DG sets, needs to adhere to prescribed CPCB noise level limits and noise control measures.
9	The Building and Other Construction Workers' (Regulation of	Ministry of Labour and Employment, Gol	This Act provides for safety, health and welfare measures of buildings and construction workers in every	Applicable during construction phase. Project proponent will ensure through its contractors that basic amenities are provided

S.N.	Act/Law Employment and Conditions of Service) Ac 1996	Agency Responsible t	or more such workers. These measures include fixing hours for normal working day, weekly paid rest day, wages for overtime, provision of basic welfare amenities like drinking water, latrines, urinals, crèches, first aid, canteens and temporary living quarters within or near the work site. This Act also requires application of the following: Building or	Failure to comply results in financial penalty
10	Workmen's Compensation Act, 1923 & Rules 1924	Labour Welfare Board, Rajasthan.	The Act requires if personal injury is caused to a workman by accident arising out of and during his employment, his employer should be liable to pay compensation in accordance with the provisions of this Act.	Applicable during construction phase. Project proponent should ensure through its contractors in case of any accident/ injury/ loss of life the workmen should be paid a minimum compensation as calculated under this act both during construction and operation phase of the project. The reporting of accidents needs to be done in prescribed forms as per the act and the incident / accident register needs to be maintained accordingly. The Act also gives a framework for calculating amount of compensation and wages.
11	The Contract Labour (Regulation and Abolition) Rules, 1971 Contract Labour	Labour Welfare Board, Punjab	The Contract Labour (Regulations & Abolition) Act, 1970 requires every principal employer of an establishment to make an application to the	Applicable. All vendors will be employed including contractors should have valid labour license. Compensation to contract workers (own and

S.N.	Act/Law (Regulation And Abolition), 1973	Agency Responsible	contract labour and to every contractor who employs or who employed on any day preceding 12months, 20 or more workmen. It does not apply to establishments where the work	•
12	Minimum Wages Act, 1948	Labour Welfare Board, Punjab	This Act provide for fixing minimum rates of wages in certain employments and requires the employer to provide to every worker engaged in a scheduled employment to be paid wages at a rate not less than the minimum rate of wages fixed by such notification for that class of employees in that employment without any deductions except as may be authorized within such time and subject to such conditions as may be prescribed.	
13	The Child Labour (Prohibition and Regulation) Act, 1986	Labour Welfare Board, Punjab	The Act prohibits employment of children in certain occupation and processes. The Act also specifies conditions of work for children, if	PIU should ensure that no child labour will be engaged at site for construction or operation works either directly or by the sub-contractors. PIU should include a clause in the

S.N.	Act/Law	Agency Responsible	Key provisions and purpose permitted to work.	Relevance to Project subcontractor agreements prohibiting employment of child labour.
14	Companies Act, 2013	PMIDC, MC	According to Schedule 135 sub -section 1, the companies meeting the threshold criteria (Minimum net worth of rupees 500 Crore, Turnover up to "1000 Crore" and having a net profit of at least '5 crore') specified should spend in every financial year, at least 2% of the average net profits of the Company made during the three immediately preceding financial years in pursuance of CSR policy.	The project will need to comply with the requirement as stated in the law.
15	Panchayat (Extension to Scheduled Areas) Act 1996	PMIDC, MC	Provisions of this rules are: A state legislation on panchayats in the scheduled area should take care of the customs, religious practices and traditional management practices of community resources.	The project will need to comply with the requirement as stated in the law.
16	Land Acquisition Act 189 (Amended in 1984) and The Right to Fair Compensation and Transparency in Land Acquisition, Rehabilitation and Resettlement Act, 2013		acquiring land for private companies. It also requires that payment of compensation for the owners of the acquired land will be four times the	Purchase or acquisition of land is required for the WTP and raw water storage. This will be voluntary, and market based. The Transmission line construction will impact the people close to ROW as well as those doing business on the ROW presently, including kiosks, shops, hawkers, encroachers, squatters, etc. proposed for the project. Hence, it will involve involuntary displacement; therefore, LARR 2013 is applicable for this project.
17	Punjab Panchayati Raj Ac	t Panchayat union	The act gives powers to the Panchayats	PIU will ensure that all grievances raised by

S.N.	Act/Law 1994	Agency Responsible	Key provisions and purpose in case there is any grievance arises by the project. There is Provision for application of consent from the respective panchayat body/village administrative officer etc., during the project life cycle.	Relevance to Project locals related to the project are addressed through grievance redressal process. O&M contractor shall be responsible for Grievance Redressal, however, PIU will ensure regular compliance
18	The Bonded Labor Syster (Abolition) Act 1976	n Ministry of Labor & Employment	The Bonded Labor System (Abolition) Act 1976: States that all forms of bonded labor stands abolished and every bonded labor stands freed and discharged from any obligations to render any bonded labor	PIU will ensure compliance.
19	The Child Labor (Prohibition and Regulation) Act, 1986	Ministry of Labor & Employment	The Act prohibits employment of children in certain occupation and processes (part II, Section 3). The Act also specifies conditions of work for children, if permitted to work. These include a working day of maximum of 6 hours a day (including rest), no work period exceeding 3 hours at a stretch, and no overtime (Section 7). The Act requires maintenance of a register for employed children	

3.2 The World Bank's Environment & Social Standards (ESS)

The World Bank's Environmental and Social Standards (ESS) are a cornerstone to its support to sustainable development. The Environmental and Social Standards set out the requirements for Borrowers relating to the identification and assessment of environmental and social risks and impacts associated with projects supported by the Bank through Investment Project Financing. The objective of these policies is to prevent and

mitigate undue harm to people and their environment in the development process. Any project that is likely to pose any form of adverse environmental impact will trigger the relevant ESSs. The ESSs relevant to this project are given below in Table 4.2

Table 3.2: World Bank's Environmental and Social Standards

ESS	ESS Objectives	Applicability to PUGWSIP	ESN	MF compliance requirements
		(Component 2)		
ESS 1 Assessment and	To identify, evaluate and manage the			U to develop an Environmental & Social
Management of	environment and social risks and impacts of	with environment and/or social		nagement Framework (ESMF),
Environmental and	the project in a manner consistent with the			vironmental & Social Commitment Plan
Social Risks and Impacts		water supply development		CP) as well as adhere to the ESMP plan.
	To adopt a mitigation hierarchy approach to:	project and will have		e PIU is required to fulfil the following
	Anticipate and avoid risks and impacts;	environmental and social impacts		•
	Where avoidance is not possible, minimize or	during planning and	1.	Develop Environmental and social
		implementation phases.	~	action plans as appropriate;
	Once risks and impacts have been minimized	ESS 1 is therefore relevant	2.	Identification of risks and
	or reduced, mitigate;	An Environmental and Casial		impacts;
	Where significant residual impacts remain,	An Environmental and Social	3.	E&S Management Plan;
	compensate for or offset them, where	Management Plan (ESMP) has to	4.	Strengthen organizational
	technically and financially feasible.	be prepared taking into		capacity and competency to manage
	To adopt differentiated measures so that	consideration the potential social		E&S risks;
	adverse impacts do not fall disproportionately	-	5.	Training for security and safety
	on the disadvantaged or vulnerable, and they	-		workers;
	are not disadvantaged in sharing development		6.	Emergency preparedness and
		Organizational structure with		response;
	project. To utilize national environmental and social	roles and responsibilities of the team within the implementing	7.	Stakeholder engagement/ grievance redressal; and
	institutions, systems, laws, regulations and	organization is required.	8.	Monitoring, reporting and review.
	procedures in the assessment, development	Considering land acquisition for	0.	Monitoring, reporting and review.
	and implementation of projects, whenever	WTP will be acquired and also		
	appropriate	burrowing & trenching activity		
	To promote improved environmental and	along common property/ roads &		
	social performance, in ways which recognize	development of OHSR a		
	and enhance Borrower capacity.	Stakeholder Engagement Plan		
	and enhance borrower capacity.	(SEP) needs to be developed and		
		implemented as well as adequate		
		implemented as well as adequate		

ESS	ESS Objectives	Applicability to PUGWSIP (Component 2)	ESMF compliance requirements
		disclosure needs to be done. This should aim to inform the community about project related adverse impacts or risks. Grievance Redressal Mechanism (GRM) will be implemented in this project System of ESS implementation monitoring with periodic audits will be established at the site.	
ESS 2: Labour and Working Conditions	To promote safety and health at work To promote the fair treatment, non discrimination and equal opportunity of project workers To protect project workers, including vulnerable workers such as women, persons with disabilities, children (of working age, in accordance with this ESS) and migrant workers, contracted workers, community workers and primary supply workers, as appropriate. To prevent the use of all forms of forced labor and child labor. To support the principles of freedom of association and collective bargaining of project workers in a manner consistent with national law To provide project workers with accessible means to raise workplace concerns	(direct workers), EHS, workers engaged through third parties (contracted workers), as well as workers engaged by the client's primary suppliers & contractor (supply chain workers). The project will involve	An LMP will be prepared to meet the ESS2 requirements. It will contain: How the implementing agency, as a part of oversight procedures will need regular monitoring of compliance to the aforesaid guidelines/ requirements and ensure that these are met at project sites. Internal audits and follow up on corrective actions to be undertaken to assess efficacy of the oversight system at the project site. Ensure adequate facilities and amenities, including health & sanitation, security, waste management and disposal measures;: adequate living/sleeping facilities and space per person; potable water that meets national standards and standards as laid down by ILO; toilets, washing and cleaning facilities; canteen/mess or fuel for cooking; locker/storage facilities; and facilities for management and disposal of garbage, sewage and other waste at the labour camp. The agency will periodically review and

ESS	ESS Objectives	Applicability to PUGWSIP (Component 2)	ESMF compliance requirements
			 monitor the condition of the labour camps at all the mentioned project sites. The worker accommodation (where needed) standards as laid down by ILO to be followed. Labour Management Procedure (LMP) to be developed. The implementing agency as a part of oversight procedures will need regular monitoring of compliance to the aforesaid guidelines/ requirements and ensure that these are met at project sites. Internal audits and follow up on corrective actions will also need to be undertaken to assess efficacy of the oversight system at the project site Borrower should develop site specific HR policy in line with the HR Policy at their State & City level. They or their appointed contractor, if any, should inform their employees about their rights under national labour and employment laws. Equal opportunity should be given to both men and women depending on their skills and capacity wages, work hours and other benefits should be as per the national labour and employment Laws at the project sites.
			Grievance Redressal Mechanism for workers should be framed under the ESMS

and the same will be implemented at

ESS	ESS Objectives	Applicability to PUGWSIP (Component 2)	ESMF compliance requirements
			project level. This is applicable both during construction and operation phase and should be supervised by MC. Provide workers with a safe and healthy work environment, considering risks inherent to the particular project sector.
ESS 3: Resource Efficiency & Pollution Prevention and Management	resources, including energy, water and raw materials To avoid or minimize adverse impacts on human health and the environment by avoiding or minimizing pollution from project activities To avoid or minimize project- related emissions of short and long-lived climate pollutants To avoid or minimize generation of hazardous and non-hazardous waste To minimize and manage the risks and impacts associated with pesticide use	& operation phase contain any hazardous material, chances of ground water and soil contamination cannot be ruled out. Contractor (construction & OM will be accountable for collection and safe disposal of hazardous material and needs to standard it's liability by keeping record of mitigation measures to standard against any future liability. Waste oil and other hazardous chemicals released from construction activities may	 Downstream water allocation and use for irrigation, fishery and other activities may be impacted if the amount of drawl is high. Water (construction) for project should be sourced & managed according to local permission & capacity. Localized and temporary impact water quality is likely during construction phase. However, impacts would be temporary and manageable. Contractors should implement measures during construction for management of construction. Further PIU will ensure through its contractors that wastes like packing material, metal, debris, cement bags, drums/ cardboards etc. are collected stored and disposed off to re-users or in appropriate authorized debris disposal areas. 1. The project site should be havin appropriate facilities for collection, treatment and dispose of sewage (septic tank and soak pit) which is used both during construction and operation

ESS	ESS Objectives	Applicability to PUGWSIP	ESMF compliance requirements
		(Component 2)	 phases should be provided estimates of water abstraction volumes from the Upper Bari Doab Canal (alongside potential
			 impacts); and 3. wastewater generated during operational phase, and expected impacts on existing sewerage system.
			PIU through its contractors will ensure sprinkling of water to reduce dust in the air. Besides, ensure to use the vehicles having valid PUC certificates & regular maintenance PIU through contractors should plan and implement pollution control measures. Practices like minimal release of waste, safe disposal of waste, wastewater management etc. should be considered in all phases of project life cycle.
ESS 4: Community Health and Safety	To anticipate and avoid adverse impacts on the health and safety of project-affected com munities during the project life cycle from both routine and nonroutine circumstances To promote quality and safety, and considerations relating to climate change, in the design and construction of infrastructure, including dams To avoid or minimize community exposure to project-related traffic and road safety risks, dis- eases and hazardous materials To have in place effective measures to address emergency events	risks to the health and safety of affected communities from project activities. The project will involve transportation of large components, which may pose safety risks to the affected	The Applicability will be both to the construction and operation phase at the WTP, Water Transmission Line & OHSR sites. In addition to the movement of heavy machinery / vehicles during the construction phase. A Traffic management plan will be in place post implementation for the transmission route areas. The Action Plan and any other relevant project-related information is to enable the influenced communities and relevant government agencies to understand these risks and impacts and will engage the

ESS	ESS Objectives	Applicability to PUGWSIP (Component 2)	ESMF compliance requirements
	To ensure that the safety of personnel and property is carried out in a manner that avoids or minimizes risks to the project- affected communities To ensure that potential GBV risks to	injuries, accidents by entering construction site by locals, Trip and fall hazards or by diseases due to unhygienic condition etc.	influenced communities and agencies on an on-going basis consistent with the requirements of the ESS.
communities and within the occupants of the labor camps itself are mitigated	<u>The ESS 4 is therefore relevant</u>	A GBV risk rating using the World Bank's GBV Risk Rating Tool will be generated and appropriate GBV risk mitigation measures will be implemented using relevant good practice notes developed by the World Bank. A management plan needs to be formulated as part of ESIA process to address the issue.	
•	e unavoidable, minimize involuntary resettlement by exploring project design alternatives. To avoid forced eviction To mitigate unavoidable adverse social and economic impacts from land acquisition or restrictions on land use by: (a) providing timely compensation for loss of assets at	vendors.	It was informed, that lands for the WTP has been identified for Amritsar, whereas for Ludhiana land and not been identified. Temporary restrictions in movement due to laying of water transmission mains. Vendors, Squatters, Encroachers will be displaced and/or livelihood impacted
		<u>The ESS 5 is therefore relevant</u>	A GRM Policy is to be framed under the system. It should incorporate procedures for lodging of grievances, processing of grievances, resolving grievances and closing of grievances. Grievance redressal framework for onsite implementation should also be formulated. The grievances would be addressed through direct & indirect methods, call, email, sms, social media, written, online, Suggestion

ESS	ESS Objectives	Applicability to PUGWSIP (Component 2)	ESMF compliance requirements
	To conceive and execute resettlement activities as sustainable development programs, providing sufficient investment resources to enable dis- placed persons to benefit directly from the project, as the nature of the project may warrant To ensure that resettlement activities are planned and implemented with appropriate dis- closure of information, meaningful consultation, and the informed participation of those affected	2	Box, Community Meetings and Meetings with Authorities responsible for welfare and development of the city. There would be one Grievance Redressal Cell (GRC) on site.
ESS 6: Biodiversity Conservation and Sustainable Management of Living Natural Resources	To protect and conserve biodiversity and habitats To apply the mitigation hierarchy and the pre- cautionary approach in the design and implementation of projects that could have an impact on biodiversity To promote the sustainable management of living natural resource To support livelihoods of local communities, including Indigenous Peoples, and inclusive economic development, through the adoption of practices that integrate conservation needs and development priorities.	The WTP project area is part of agricultural (modified ecosystem) with similar land use all around. No schedule -I species according to Wildlife Protection act, 1972 is reported from the project site. The ESS -6 not relevant for this	
ESS 7: Indigenous People/ Sub Saharan African Historically Underserved Traditiona Local Communities	To ensure that the development process fosters full respect for the human rights, dignity, aspirations, identity, culture, and I natural resource- based livelihoods of Indigenous Peoples/ Sub-Saharan African Historically Underserved Traditional Local Communities To avoid adverse impacts of projects on	Neither Amritsar, nor Ludhiana have any population of indigenous people. The project area or parts thereof also do not fall in any notified Tribal Zone. Therefore, ESS 7 not relevant for this project.	

ESS	ESS Objectives	Applicability to PUGWSIP (Component 2)	ESMF compliance requirements
	Indigenous Peoples/Sub-Saharan African		
	Historically Underserved Traditional Local		
	Communities, or when avoidance is not		
	possible, to minimize, mitigate and/or		
	compensate for such impacts		
	To promote sustainable development		
	benefits and opportunities for Indigenous		
	Peoples/Sub- Saharan African Historically		
	Underserved Traditional Local Communities		
	in a manner that is accessible, culturally		
	appropriate and inclusive		
	To improve project design and promote local		
	support by establishing and maintaining an		
	ongoing relationship based on meaningful		
	consultation with the Indigenous		
	Peoples/Sub- Saharan African Historically		
	Underserved Traditional Local Communities		
	affected by a project throughout the project's	5	
	life cycle		
	To obtain the Free, Prior, and Informed Con-		
	sent (FPIC) of affected Indigenous Peoples/		
	Sub-Saharan African Historically Underserved		
	Traditional Local Communities in the three		
	circumstances described in this ESS		
	To recognize, respect and preserve the		
	culture, knowledge, and practices of		
	Indigenous Peoples/Sub-Saharan African		
	Historically Under- served Traditional Local		
	Communities, and to provide them with an		
	opportunity to adapt to changing conditions		
	in a manner and in a time- frame acceptable		
	to them		

ESS 8: Cultural Heritage To protect cultural heritage from the adverse This ESS 8 is relevant when

Chance find Procedure will be provided in

ESS	ESS Objectives	Applicability to PUGWSIP (Component 2)	ESMF compliance requirements
	impacts of project activities and support its preservation To address cultural heritage as an integral aspect of sustainable develop To promote meaningful consultation with stake- holders regarding cultural heritage To promote the equitable sharing of benefits from the use of cultural heritage	tangible forms of cultural	the ESMP in case of discovery of any artefacts/ structures, places with beliefs, and/ or settlement of yore in the future at proximity of the project area.
ESS 9: Financial Intermediaries	To set out how the FI will assess and manage environmental and social risks and impacts associated with the subprojects it finances To promote good environmental and social management practices in the subprojects the FI finances	Therefore ESS 8 is relevant There are no FIs involved in this project. Therefore, ESS 9 not applicable for this project.	
	To promote good environmental and sound human resources management within the F	I	
ESS 10: Stakeholders Engagement and Information Disclosure	To establish a systematic approach to stake- holder engagement that will help Borrowers identify stakeholders and build and maintain a constructive relationship with them, in particular project-affected parties To assess the level of stakeholder interest and support for the project and to enable stake- holders' views to be taken into account in project design and environmenta and social performance	s construction of WTP, laying of water transmission lines and development of OHSR will immensely benefit the local population and in the same time expose to significate negative environment & social risks during	Stakeholder Engagement Plan (SEP) is to be prepared. Identification of project affected persons, interested parties -civil societies, residents, Vulnerable groups – aged, women, disabled, children need to be engaged, informed, record their views, suggestions & grievance and address the concerns. Project Grievance Mechanism by addressing

ESS	ESS Objectives	Applicability to PUGWSIP (Component 2)	ESMF compliance requirements
	To promote and provide means for effective and inclusive engagement with project- affected par- ties throughout the project life cycle on issues that could potentially affect them To ensure that appropriate project information on environmental and social risks and impacts is disclosed to stakeholders in a timely, understandable, accessible and appropriate manner and format To provide project-affected parties with accessible and inclusive means to raise issues and grievances and allow Borrowers to respond to and manage such grievances.	As such, in order have prior,	ES performance feedbacks by formal and informal process. Grievance redress system development – support task team, single entry point at the corporate level. An appeals committee will be setup for the grievant, if they are not satisfied by the outcome of GRM.

CHAPTER 4: ENVIRONMENTAL AND SOCIAL BASELINE

In order to predicate various types of environmental and social impacts likely to arise due to implementation of the project, it is essential to establish the baseline environmental setting of the physical, natural and socio-cultural environmental parameters along the project and within the project influence area. Details of the baseline environmental parameters are required for decision making for the project design, implementation and operation from the environmental and social point of views. The data was generated through primary data collection (direct monitoring) and secondary sources (published data).

4.1 Ludhiana and Amritsar Cities

Ludhiana, popularly known as "Manchester of North India," is a major industrial and commercial node, while Amritsar is a historic city having its own socio-cultural profile. The general land use pattern is spreading beyond the municipal boundaries and expansion in the peri-urban or urban fringe areas. There is expansion of urban activities along all major roads with establishment of large show rooms, new residential development, technical and other specialized institutions, recreational resorts and eateries around these cities.

The Amritsar is located in the north west part of Punjab along India- Pakistan border; while Ludhiana is located in the centre of the state connected with efficient road/rail networks with all parts of the country. The enhanced and improved transport connectivity in the central belt of Punjab is one of the major factors for the expansion of liner urban activities.

As per the 2011 census, it is observed that every third citizen residing in urban areas of Punjab reside either in Ludhiana or in Amritsar. Out of the 211 urban settlements in Punjab, Ludhiana and Amritsar share 20 and 13 per cent of the total urban population respectively. These two Class I cities are the backbone of the shifting economies of the state; their combine share is around 60 per cent in total urban population of the state.

The Amritsar city has shown negative growth of industry during 1995- 2009 phases. There are quite fluctuating growth trends as compared to previous years. Ludhiana has the highest urban growth rate of 71.77 per cent in the year 1991, which is reduced to 34.11 per cent in year 2001. There is steady rise of the growth of Amritsar from 19.16 per cent in1991 to 41.15 per cent in 2001 and again falls to 13.22 per cent in 2011. These two cities accommodate 49 per cent industries of the state which accounts 43 per cent of the total industrial workers of the state (2009).

4.2 Land Use Character of Amritsar and Ludhiana

Amritsar is a dominant socio-political centre with mild growth of urban population. It is the second metropolitan city of Punjab having a population of 1.13 million in the year 2011. It comes in the tier III category of Indian cities and is one of the priority areas of the state. The tier III and IV cities need to have initial state support to generate its own resources (McKinsey 2010). The land use distribution and its future approach will be seen in this context. There is sizable concentration of Industries in the city which is 5.35 per cent of the total land use of the city. The commercial use is 4.72 per cent. The second highest land use is of public and semi-public activities which is 8.86 per cent of the total use. Amritsar has the district level offices; specialized educational institutes also hosted specialized socio-cultural organization,

NGOs and CBOs. The existence of cantonment areas is not considered as an important part of the city, despite this city also has number of institutional areas which all constitutes 10.58 per cent of the government land. This government land is most likely to be used as one of the easy way to transform the urban land uses

The size of Ludhiana is increasing very fast as there is 307 per cent increase in the total land use of the city from 1991 to 2007. The large agricultural area of the city has been incorporated in the Local Planning Area (LPA) of the city. Ludhiana has been considered as a leading industrial city and an increment of 253.6 and 659.4 per cent for residential and industrial uses has been proposed respectively. The area under commercial is also proposed to increase 522.1 % while area under traffic and transportation is proposed to increase only 139.7 %

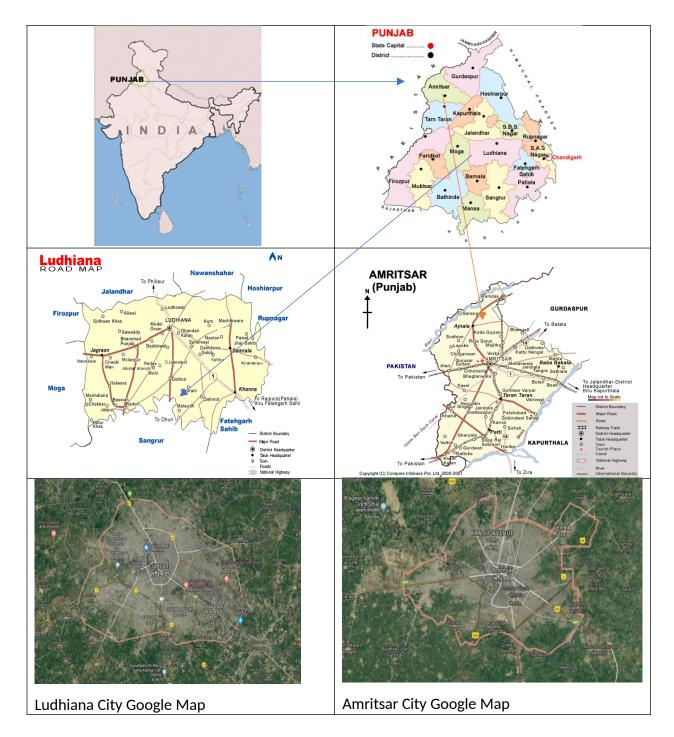


Figure 4.1: Map showing the study area and participating cities of Ludhiana and Amritsar

4.3 Environmental Baseline of Ludhiana

Ludhiana is the most centrally located district in the Malwa region of the state of Punjab. For administrative purposes it has been placed in the Patiala Division. It lies between north latitude 30°-34' and 31°-01' and east longitude 75°-18' and 76°-20'. It is bound on the north by the Satluj River, which separates it from Jalandhar district. The river forms its northern boundary with Hoshiarpur district. On other sides it shares common boundaries with Rupnagar district in the east, Moga district in the west, and Barnala, Sangrur and Patiala districts in the south and southeast, respectively. The city is located in district Ludhiana, which is the most centrally located district of the Punjab state.

Climate

The climate of the district is characterized by dryness except a brief spell of monsoon season in a very hot summer and a bracing winter. The cold season extends from mid-November to the early part of March. The succeeding period up-to the end of June is the hot season. July, August and half of September constitute the southwest monsoon. The period from mid-September to mid-November is considered as post monsoon. June is generally the hottest month. Hot and scorching dust laden winds blow during summer season. May and June are the hottest months with daily average temperature going up to 44°C and minimum average daily temperature as 24°C. Hot scorching dust laden winds blow during the summer season and on individual day the temperature sometimes goes up-to 45°C to 47°C. With the on-set of monsoons in July there is appreciable drop in temperature but due to increased moisture in the air the weather becomes uncomfortable. After monsoon in September the night temperature drops appreciably. December and January are the coldest months when the maximum average daily temperature is around 22°C and minimum about 6°C. The yearly variation is from 4.0°C min to 45°C max. Monthly average temperatures and rainfall of the area are given in Table 3.2. The normal annual rainfall of the district is 680 mm which is unevenly distributed over the area in 34 days. The south west monsoon sets in from last week of June and withdraws in end of September, contributory about 78% of annual rainfall. July and August are the wettest months. Rest 22% rainfall is received during non-monsoon period in the wake of western disturbances and thunderstorms. Generally, rainfall in the district increases from southwest to northeast.

Air quality

The ambient air quality data observation as shown in Table 4.1, reflects the fact that dust level is higher in most locations mainly due to transportation and industrial sectors.

Table 4.1: Ambient air quality at Ludhiana

Station Name: - United Cycle Parts Building, Gill Road, Ludhiana (Earlier Punjab Pollution Control Board Office, Gill Road, Ludhiana)

Month		RSPN	1 (µg	//m³) NO _x (μg/m³) SO ₂ (μg/m³)			NO _x (µg/m ³)			NO _x (μg/m³) SO ₂ (μg/m					NO _x (μg/m ³) SO ₂ (μg			m³)	
	2015	2016	2017	2018	2019	2015	2016	2017	2018	2019	2015	2016	2017	2018	2019				
January	120	78	117	195	132	27	26	23	44	25	10	11	14	8	15				
February	98	98	133	116	94	29	25	22	49	23	11	10	12	7	9				
March	66	93	150	118	77	27	26	20	50	21	9	10	11	8	11				
April	71	144	125	121	139	26	28	25	40	20	9	12	9	7	13				
May	92	137	134	96	142	27	28	23	30	20	11	10	10	8	14				
June	83	168	162	165	154	26	28	28	29	20	10	10	11	8	11				
July	45	130	127	55	126	21	28	22	22	17	8	8	10	7	9				
August	105	93	119	84	160	23	19	20	21	24	13	7	9	7	10				
September	134	101	123	89	152	26	19	23	22	21	13	8	11	7	10				
October	161	131	199	140	148	27	28	24	30	29	11	10	9	9	9				
November	167	166	286	131	202	27	33	46	35	36	11	13	10	11	8				
December	102	137	185	129	193	25	24	42	28	29	8	11	8	13	9				
Annual	104	123	155	120	143	26	26	27	30	24	10	10	10	8	11				
Avg.																			

Source: Punjab Pollution Control Board (ppcb.gov.in)

Hydrogeology

The subsurface geological formations of the study area comprise of sand, silt, clay and kankar in various proportions. In general, the ground water of the area is fresh as Industrial growth is less here. The aquifer disposition of the area is revealed by drilling data carried out down to 408 m by Central Ground Water Board and state govt. The lithological data of these boreholes indicate the presence of many sand beds forming the principal aquifers separated by clay beds at various depths.

The data indicates presence of about 5 prominent sand horizons down to 400 m depth separated by thick clay horizons.

- 1. The first aquifer generally occurs between 10 and 30m.
- 2. The second is between 50 and 120m.
- 3. Third between 150-175m.
- 4. Forth between 200- 250m and the fifth between 300- 400m.

The depth to water level in the region ranges between 20-30 meters. During the pre-monsoon period depth to water level varies between 2.89-27.30 m bgl and in post monsoon it ranges between 4.32 to 31.22 m bgl. The long-term water trend indicates that the water level showing decline ranges from 0.11 m /y -1.34 m/year.

Geomorphology and Soil

The area is occupied by Indo-Gangetic alluvium of Quaternary age and occupied by Indo-Gangetic alluvium. And there are no surface features worth to mention except that area is plain and some small natural drains. Soil is the end product of the parent material resulting from the consistent influence of climate, topography and the natural vegetation over a long period of time. In the study area soil characteristics are influenced to a very limited extent by the topography, vegetation and parent rock. The variations in soil profile characteristics are much more pronounced because of the regional climatic differences. The soil of this zone has developed under semi-arid condition. The soil is sandy loam with normal reaction (pH from 7.8 to 8.7).

Natural Calamity - Seismic activity & Flooding

Punjab is vulnerable to 21 types of hazards out of 33 identified by the High-Powered Committee (HPC) of Government of India into 5 sub-groups. Apart to identified hazard by HPC, state has high impact of Groundwater and Surface water Pollution, and depletion of groundwater level and which needs to be addressed as hazard. A major part of geographical area of the state is prone to floods although substantial part has been protected through flood control measures The State of Punjab suffers mainly from two natural hazards, namely, flood and earthquakes, of which floods have quite a high frequency of occurrence, whereas earthquakes of M > 5.0 have a moderate frequency within and close to the boundary of the State.

A major part of geographical area of the state is prone to floods although substantial part has been protected through flood control measures. Nevertheless, the protected area also faces risk, although in reduced magnitude, because of possibility of flood in case of failure of protection works. The district wise damage risk study shows high to very high from flood to a large number of houses and medium risks to many houses in the protected area from the consideration of possibility of failure of flood control works in extreme floods. As per records, about 62,000 houses are damaged due to floods annually on an average. The maximum damage of 627000 houses was reported in floods of 1955. Many flood control works including embankments have been constructed in the state. Possibility of failure of the works at vulnerable points is a major consideration for flood disaster mitigation. Also house

constructions should follow the Guidelines and the settlement planning should be based on Land Use Zoning Guidelines.

Based on tectonic features and records of past earthquakes, a seismic zoning map of India has been prepared by a committee of experts under the auspices of Bureau of Indian Standard (BIS Code: IS: 1893: Part I 2002). In this seismic zoning map, most of the area of Punjab State lies in Zone III and IV. However, northern boundary of Punjab State with Himachal Pradesh is in close proximity to Zone V. The Zone III and IV are broadly associated with a seismic intensity VII and VIII on MMI scale respectively. From the earthquake hazard map given in the above, it is seen that about 50 percent of the area of the state in the north, consisting of Amritsar, Gurdaspur, Hoshiarpur, Jalandhar, Kapurthala, Ludhiana, Patiala and Rup Nagar districts is liable to MSK Intensity VIII and about 45 percent could have Intensity VII. An earthquake of M 5.5 occurred in Kapurthala district in 1952 and much larger earthquakes of M 7.0 to 8.0 have occurred in Himachal Pradesh at about 50 to 60 km from the State boundary, which could cause moderate to heavy damage in the districts of Gurdaspur, Amritsar and Hoshiarpur. The districts of Firozpur, Faridkot, Patiala, Mansa, Sangrur and Bhatinda lie in Zone III. The districts of Amritsar, Gurdaspur, Hoshiarpur, Jalandhar, Kapurthala, Ludhiana, Rupnagar lie in zone IV.

Biodiversity

The area being mainly an agricultural one, vast tracts of land are under cultivation with the result that very little of the natural vegetation is left. Forested land is scarce. The dominant scattered trees in this area are Dalbergia sissoo (Shisham) and *Morus Alba* (Tut) with one or the other predominating in the different parts of the forest. The Willow, *Salix tetrasperma* (Baishi) is found in the low- lying areas. Other trees met with in the forest are *Prosopis spicigera* (Chhonkar or Jand) (Mesquite), *Acacia nilotica* (Kikar), *Parkinsonia aculeate* (Valaiti Kikar), *Leucaena leucocephala* (Valaiti banal) and *Ehria laevis*. The *Phoenix dactylifera* (Datepalm) (Pindkhajur) has been seen to invade parts of certain compartments in the parts of the forest and in some places has ousted the tree species altogether. The blanks in the forest are covered by *Desmostachya bipinnata* (dab grass). This grass sometimes chokes the seedling of the forest trees and thus interferes with their regeneration. Similarly, *Acacia farnesiana* and the *Phoenix dactylifera* often interfere with growth of more useful species in the Reserve Forest. The district, being a predominantly agricultural and heavily populated area, can boast of very little natural vegetation and forested land. As a result of increasing emphasis on intensive cultivation of available land and bringing more and more areas under the plough, even such pockets as may be described the habitat or sanctuary for wildlife have been eliminated during recent years.

Infrastructure

Overground infrastructure in the city is relatively in a good condition. However, most of the underground networks for water supply, sewerage and drainage are old and require dismantling and rehabilitation. Further detailed studies will be required to determine the future course of action for underground utilities. The road network is uniformly laid out but requires uplift in terms of streetscape, walking and bicycle paths, signage, wayfinding, landscape and urban design character. The area also has a number of health and education institutes like Govt. College for Boys, Swami Dayanand Medical College, Khalsa College and PAU adjacent to it. The area is of high importance in the city both locally and regionally due to its context and varied mix of uses. Interventions in this selected area would allow the SCP to have maximum citizen impact and allow for maximum visibility and regional recognition as a pilot area for Ludhiana City.

Total road network area is 12.7 Sq.Km. (8% of municipal area of 159.3 Sq.Km). 16 lakhs registered vehicles (annual growth rate of 9.79% or overall 711% in 21 years) and fleet of 150 buses running

through LCBSL (MC). Ludhiana serves water through ground water (approx. 900 tube wells) and NRW>20%. There is reduction in number of hours of water supply. Provision of online payment of water supply bills is available

Currently 2 waste dumping sites function at Jainpur, Jamalpur. Zone D disposes MSW at Jainpur while remaining 3 zones at Jamalpur site. Door to door collection by private parties increased from 10% to 24% (2012 to 2015) (SPV A2Z), whereas overall city-wide collection is 90%, Lifting from secondary dump points to landfill sites is 100% with deployment of additional machinery

Ludhiana is the first city in North India to be covered under 'Safe City Project' with1700 CCTV cameras in phases covering 25 points of the city. The project will ensure proper surveillance and monitoring for public safety. Additional police patrol has been put in place for better surveillance. Surplus power is available in Punjab. Ludhiana has 24X7 power supply and improved its coverage to 100% of city area with 100% metered connection. City also achieved outages less than 6%. City is under process of GIS based digitization of entire power distribution network.

The city is spread over an area of 159.3sq.km. The present road network is spread over 12.72 sq.km of area, which accounts for 8% of the total municipal area. The total road length is 1356 km, and the equivalent road length is 3390 km. The city has roads ranging from 6 to 35 m width. The existing road network of Ludhiana is radial in pattern converging into the heart of the city. Ludhiana is located centrally in the State and hence very good connectivity to various important cities like Delhi and Chandigarh; cities of other states like Ambala, Shimla, and cities within the state like Jalandhar, Amritsar, Ferozpur, etc.

Socio-Economic Baseline of Ludhiana

Ludhiana city is the largest urban centre in terms of area and population. With a total area of 159.37 sq. km. the city is home to 1.6 million people and has 234,000 households. As per Census 2011, the decadal growth rate of the city (between 2001 and 2011) was 15.36 percent, suggesting inward migration. About 14 percent of the population of the city belongs to the Scheduled Castes. The presence of Scheduled Tribes in the city is negligible.

Demographic Profile:

With total population of 16,18,879 population size, Ludhiana is a well-known industrial hub and a home to the largest migratory population in the State. The density of population is reported to be 10,158 per sq. km which is highest in the state of Punjab.

Table 4.2: Demographic Profile of Ludhiana

Sr. No.	Indicators	Ludhiana Municipal Corporation
1	Total Population	1618879
2	Share of ULB population in Dist. Urban Population (%)	78.22
3	Area (sq. km)	159.37
4	Density of population (person per sq. km)	10158
5	Literacy rate (%)	85.77
6	Schedule Caste (%)	14.32
7	Schedule Tribes (%)	0
8	Youth, 15-24 years (%)	19.81
9	Slum Population (%)	15.08

10 Working age group, 15-59 years (%) *Source: Census of India*, 2011

66.82

Economic Profile:

The per capita income within the Municipal limits are reported to be Rs. 51,633 against that of the State, which is reported to be Rs. 42,868. Similarly, the rate of urban poverty is reported to be about 9.51 percent.

Table 4.3: Economic Profile of Ludhiana

Sr.	Indicators	City (MC)
No.		
1	Per Capita Income (Rs.) at 2004-2005 constant price	51633
2	Urban Poverty (% of Urban Population)	9.51
3	Work Status: 2011-12 (%)	
	Self Employed	33.74
	Regular/ Wage salaried employees	63.6
	Casual labour	2.66
4	Sectoral Distribution of Workers, 2011-12 (%)	
	Primary	0.85
	Secondary	51.49
	Tertiary	47.66
Sourc	e: Census of India, 2011; Directorate of Economics and Statistics of Respective Sta	te Government and
for all	India-Central Statistics Office	

Occupational Profile

As per the 2011 Census, total workers in the city are around 5 lakhs, of which nearly 80 percent are males. Out of the total workers in the city, nearly 82% (or 4.37 lakhs) are main workers. Amongst the main workers, males constitute nearly 84% of the work force. This indicates very low female workforce participation, especially in the organized sector. The number of marginal workers in the city was 57,000 of which 60 percent were male and 40 percent female. Women constitute more than 60 percent of non- workers in the city and also form a majority of marginal workers with seasonal employment.

Existing Land Use:

Ludhiana city has a mixed land use with agricultural land and water bodies comprising the major proportion of land use, followed by residential areas.

Table 4.4: Ludhiana City - Land Use Pattern

S No	Land Use Category	Area (in hectares)	Percent of Total Area
1	Residential	1227	3 9.65
2	Commercial	85	1 0.67
3	Mixed land use	127	7 1.01
4	Industrial	325	1 2.56
5	Recreational	30	0 0.23
6	Traffic & Transportation	427	5 3.36
7	Utilities	15	0 0.12
8	Government	50	2 0.40

1752	1.53
102291	80.47
127122	100.00

Source: Draft Master Plan for Ludhiana 2007

Literacy:

Average literacy rate of Ludhiana in 2011 was 82.2 percent as compared to 76.50 in 2001. Male and Female literacy rates were 85.98 and 77.88 in 2011 respectively. For 2001 census, same figures stood at 80.30 and 71.90 in Ludhiana District. Total literate in Ludhiana District were 2,560,225 of which male and female were 1,428,348 and 1,131,877 respectively (*Source: Census of India, 2011*).

Sex Ratio:

The sex ratio was 873 (females per 1000 males) in 2011 against 824 in 2001 (*Source: Census of India*, 2011). Similarly, in the category of child sex ratio (0-6 age), 860 was reported in 2011 against 817 in year 2001 indicating a marginally improving sex ratio in the city.

Urban Poverty

As per estimates, poverty in the urban areas of Ludhiana district (comprising the municipal areas) is estimated to be around 9 percent. This is almost double the poverty in the rural areas of the district. Within the city, there are pockets where the incidence of poverty is as high as 50 percent, suggesting high inequality in income distribution.

As per Census 2011, at least 15% of Ludhiana's estimated population of 1.6 million live in slums; this does not include a significant number of the homeless and others from non-notified slums who remain outside the purview of municipal records. Absence of safe portable water, sanitation and toilets, waste collection and other civic amenities in slums make the quality of life poor.

Rapid growth of the city has resulted inward migration of poor population from less developed areas of Punjab and states like Bihar, UP, Haryana and Rajasthan. Due to low income levels and inadequate housing facilities, several slum clusters have mushroomed in and around the city to accommodate these migrants.

Tourism:

According to the Department of Statistics at Punjab Heritage and Tourism Promotion Board (PHTPB), about 32 lakh Domestic Tourist Visits (DTV) and 23,000 Foreign Tourist Visits (FTV) were reported to have visited Ludhiana city in year 2014. Ludhiana is the second most visited district and Punjab's major business centre, accounting for 15.22% of the Domestic Tourist Visits and 11.35% of the Foreign Tourist Visits.

4.4 Environmental Baseline for Amritsar

Climate

The climate of the Amritsar is characterized by general dryness except in the brief South -West Monsoon season, a hot summer and bracing winter. The year may be divided in four seasons. The cold season is from November to March. The period from April to June is the hot season. The South- West Monsoon season is from about the beginning of July to the first week of September. The succeeding period lasting till the beginning of November is the post-monsoon or transition period. The project zone

lies in the sub-tropical region with four distinct seasons similar to Ludhiana. From about the end of March, temperatures increase steadily till June which is the hottest month with mean daily minimum at 25.2°C. The heat during the Summer is intense and the hot dust laden winds which blow during the afternoons add to the discomfort with the onset of the Monsoon in the district by about the end of June or the beginning of July, there is appreciable drop in the day temperature. The nights are, however, as warm during the Monsoon as in summer and due to the increased moisture in the Monsoon air, the weather is often oppressive. After the withdrawal of the Monsoon early in September while the day temperatures remain as in the Monsoon season, nights become progressively cooler. From October, there is a rapid drop in the temperatures. January is generally the coldest month with the mean daily maximum at 4.50C. During the cold season, the district is affected by cold waves in the rear of passing western disturbances and the minimum temperature occasionally drops down to a degree or two below the freezing point of water. Frosts are common during the cold season.

The average annual rainfall in the Amritsar is 541.9 mm. The rainfall in the district increases generally from the South-West towards the North-East and varies from 435.5 mm at Khara to 591.7 mm at Rayya. About 74 per cent of the annual normal rainfall in the District is received during the period June to September and as much as about 13 per cent of the annual rainfall occurs during the period December to February. The variation in rainfall from year to year is large. In the 50-year period 1901 to 1950, the highest annual rainfall amounting to 184 percent of the normal occurred in 1917, while the very next year was one with the lowest annual rainfall which was 54 per cent of the normal.

Ambient Air quality

Table 4.5: Ambient air quality in Amritsar

In Amritsar, there is 1 continuous air monitoring station (CAMS) reporting data for all the criteria pollutants and 3 manual stations reporting data on RSPM, SO2, and NO2. Ambient Air Quality of Amritsar indicates pollution and the level of parameters like PM2.5 and PM10 are higher than prescribed limits. However, all other parameters are well within the limits.

Month	RSPM (µg/m³)				NO _x (μg/m³)				SO ₂ (µg/m ³)						
	2015	2016	2017	2018	2019	2015	2016	2017	2018	2019	2015	2016	2017	2018	2019
January	202	246	310	170	199	39	40	41	29	32	14	17	14	11	13
February	195	225	135	173	123	38	38	34	30	29	13	17	12	13	12
March	184	225	198	146	163	37	39	35	35	33	12	18	12	12	11
April	208	239	213	159	163	39	39	36	37	37	14	17	13	13	12
Мау	210	-	192	205	198	40	-	36	39	38	14	-	12	13	13
June	188	208		230	179	39	36	-	38	39	13	14		12	13
July	181	128	153	168	162	37	33	28	33	36	13	12	12	12	13
August	141	152	143	133	113	37	32	30	34	33	13	11	12	13	12
September	153	217	140	128	138	38	34	30	35	33	14	11	11	11	12
October	180	211	216	198	143	37	40	34	30	35	13	13	13	12	14
November	194	231	361	252	178	38	40	43	32	33	14	13	14	12	13
December	190	310	188	194	183	39	41	30	31	35	15	14	11	12	13
Annual	186	217	204	180	162	38	37	34	34	34	14	14	12	12	13
Avg.															

Station Name: - Punjab Pollution Control Board, R.O. Building, Plot No. 164, Amritsar (Earlier Nagina Soap Factory, Batala Road, Amritsar)

Source: Punjab Pollution Control Board (ppcb.gov.in)

Hydrogeology

The district forms part of Uppar Bari Doab and is underlain by formations of Quaternary age comprising of alluvium deposits belonging to vast Indus alluvial plains. Sub surface geological formations comprise

of fine to coarse grained sand, silt, clay and kankar. Gravel associated with sand beds occurs along left bank of Ravi. The beds of thin clay exists alternating with thick sand beds and pinches out at short distances against sand beds. Central Ground Water Board has carried out ground water exploration up to a depth of 450 meters at village Kohala (Lopoke) in Chogwan block. Total thickness of alluvium is expected to be more than 450 m as bedrock has not been encountered up to that depth.

Geomorphology and Soil

Amritsar District falls in between Ravi River and Beas River. Ravi river flows in North West of the district and forms International Border with Pakistan. Beas River flows in the Eastern part of the District. Soils in the western part of the district are coarse loamy, calcareous soils, whereas in the central part of the district soils are fine loamy, calcareous and are well drained.

Depth to water level in the district ranges from 11.61 to 24.30 m BGL during pre-monsoon period and between 12.26 to 24.04 m BGL during post monsoon period. Water level in the northern and eastern part of the district comprising Ajnala, Chogawan and Harsha China blocks are less than 15 m while in Verka, Majhitha, Jandiala, Raya and Tarsikka blocks it is > 20 m. The net replenishable ground water availability in the district has been assessed as 123026 ham. Gross ground water draft for all uses in the district is 220547 ham, leaving a shortfall (overdraft) of 100214 ham. Ground water development in all the blocks has exceeded available recharge; hence all the blocks have been categorized as over exploited. The stage of ground water development in Amritsar district has been assessed as 179 %.

Biodiversity

The area being mainly a modified urban area, with the result that very little of the natural vegetation is left. Forested land is absent. The various trees planted in Amritsar are Ficus infectoria (Pilkhan), Terminalia arjun (Arjan), Terminalia bellirica (Behada), Schleichera trijuga, Melia azedarach (Drek), Grevillea robusta (Silver oak), Bombax ceiba (Simal), Putranjiva roxbhurgii (Putranjiva), Chukrasia tabularis (Chikrasi), Ficus religious (Pipal), Ficus benghalensis (Bor), Syzigium cumini (Jamun), Anthocephalus cadamba (Kadamb), Delonix regia (Gulmohar), Ficus glomerata (Goolar), Michelia champaca (champak), Mimusops elengi (Maulsiri), Sterculia alata (Buddha's coconut) etc. The fauna in the area consists of House crow (Corvus splendens); Myna (Acridotheres tristicus); Pigeon (Columba livia); House Rat (Rattus rattus); Hare (Lepus vigricollis); Parrot (Psittacula kraweri); Indian cuckoo (Megalaima merulinus); Common Bee-eater (Merops orientalis); Partridge (Francolinus pondicerianus) and other common domesticated animals as cows, bulls, buffaloes, pig etc.

Socio-Economic Baseline of Amritsar

Amritsar is a city in North-Western India which is the administrative headquarters of the Amritsar District located in the Majha region of the Indian state of Punjab. The city origin lies in the village of Tung and was named after the lake founded by the fourth Sikh Guru Ram Das in 1574. As per the 2011 census, Amritsar municipality had a population of 1,132,761.

Population Trends

As per Census 2011, the total population of Amritsar City was 13.34 lakhs and the total number of households was 273,000. The decadal growth rate of the city (between 2001 and 2011) has been 15.47 percent, suggesting inward migration towards this urban centre. About 23 percent of the population of the city belongs to the Scheduled Castes. The presence of Scheduled Tribes in the city is negligible.

Literacy

The total literacy of the city is 74.5 percent, with male literacy at 77 percent and female literacy standing at 72 percent. The gap in female literacy rates is 5%.

Sex Ratio

The city of Amritsar is showing a declining sex ratio over the decades. In 2001, the sex ratio in the city was 889 females for every 1000 males. This decreased to 871 females for each 1000 males in 2011. Nearly 10.4 percent of population of the city is under-5 years of age. The city has a high dependency ratio (total number of non-workers dependant on total number of workers) of 214 against the state average of 167.

Population Density

The total area of Punjab is 50,362 sq. km with a population density of 551 persons per sq km in 2011. This is higher than the national population density of 382 persons per sq. km. Amritsar city has an average population density of 928 persons /sq.km, which is far higher than both the State's and India's population density respectively.

Existing Land Use

As per the existing Land Use Plan-Amritsar M.C (2010), 58.54% of the total municipal corporation area is built over while the remaining 41.5% of the area is under agriculture, allied use or is vacant land. Water bodies constitute approximately 1 percent of total land area available.

The existing area under commercial and industrial use constitutes 5.89% of the total developed area of Municipal Corporation Amritsar, while Traffic and Transportation takes nearly 10 % of the total developed area of the city, which comprises roads, railway line, terminals such as bus stand, truck stand, railway station, airport and parking lots/areas existing in the Amritsar city. (Source: City Hriday Plan 2010 Volume I)

S No	Land Use Category	Percent of Municipal Area					
1	Residential	29.82					
2	Commercial	2.76					
3	Industrial	3.13					
4	Mixed land use	0.47					
5	Public and Semi Public	5.19					
6	Govt land	6.12					
7	Utilities and Services	0.19					
8	Traffic and Transportation	9.75					
9	Recreation and Open spaces	0.88					
10	Special Areas	0.16					
11	Agriculture	35.10					
12	Water bodies	1.08					
13	Plantations and Orchards	1.95					
Source: Draft Master Plan for Amritsar (2010-31)							

Table 4.6: Land Use Pattern in Amritsar

Occupational Profile

As per the 2011 Census, total workers in the city are around 5 lakhs, of which nearly 80 percent are males. Out of the total workers in the city, nearly 82% (or 4.37 lakhs) are main workers. Amongst the main workers, males constitute nearly 84% of the work force. This indicates very low female workforce participation, especially in the organized sector. The number of marginal workers in the city was 57,000 of which 60 percent were male and 40 percent female. Women constitute more than 60 percent of non-workers in the city and also form a majority of marginal workers with seasonal employment.

Distribution of workforce as per industry / activities

About 93% of the workers in Amritsar city are engaged in tertiary activities, 4% in household industry and 3% in primary activities working as cultivators or agricultural labourers. Out of the total workers in Amritsar city, 26.96% are engaged in wholesale and retail trade followed by 21.94% in manufacturing, processing and repairs industry and 20.67% in public administration and others since Amritsar is also the district headquarter and an important administrative city. There has been a recent spurt in the number of workers in the construction, manufacturing processing and repair industry (household industry). Though this provides high employment, it is also a source of high pollution in the residential areas. More than 99% of the industries in Amritsar city (17,985 in nos.) are small scale manufacturing units and provide employment to more than 81,772 workers. This constitutes more than 70 percent of the industrial employment in the entire district

Urban Poverty

According to (BPL) Below Poverty Line Survey of Amritsar City (conducted in 2006 during preparation of the City Development Plan) a total of 16,655 households i.e. 95,200 persons constituting 9% of city population fall under BPL category.

Between the period 1981- 2011 the number of slum dwellers in Amritsar city has increased from 32,632 (1981) to 332,274 (2011), recording more than ten times increase in slum population. The total slum population, constitutes approximately 29.33 percent of total 2011 population (*Census 2011*). As per the Draft Amritsar Master Plan 2011 (prepared by the Town and Country Planning Department under the MCA), the slum population of the city was 4,07,428 persons spread across 63 slum settlements. This constitutes more than one-third of the total population in the city.

Apart from these 63 notified slums, there are about 446 unauthorized colonies within the municipal limits and its periphery lacking basic infrastructure and amenities. The decadal growth of slum population is 55 percent as compared to 15.47 percent for the entire city.

Looking at spatial distribution of slums, majority of them are located in the southern part, close to the walled city. Concentration of slums on the southern part was largely on account of haphazard and unplanned development in the area besides absence of major development schemes. On the other hand, northern side is better placed due to lesser number of slums. This is due to the fact that majority of development schemes and development took place in the northern part. About 71.87 percent of the slum population has access to safe drinking water whereas 28.13 percent population is still dependent upon make-shift arrangements. Nearly two-fifths residents of the slum belong to the scheduled castes. (*Source: Municipal Corporation, Amritsar-Survey on Slums 2011*).

Access to Basic Services

Water supply: The total distribution network existing in the Amritsar City is 1,264 km in length. Under Phase I and Phase II of the AMRUT program 324 Kms of additional pipelines are planned to be laid. The existing water supply system covers about 83% of city. As per MCA records, the total registered water supply connections in Amritsar City is 203,833, constituting nearly 65% of the total water supply connections in the city.

Sewerage: Amritsar City has 1,410 kms of sewerage network. The sewerage network coverage as per SLIP Report is 78 %.

Tourism

Amritsar is an important tourism destination for both domestic and foreign tourists owing to the presence of several religious and historical sites. According to Department of Statistics at Punjab Heritage and Tourism Promotion Board (PHTPB), about 1.1 crore Domestic Tourist Visits (DTV) were reported in Amritsar city in 2014 and 1.75 lakh Foreign Tourist Visits (FTV). These constituted more than 55 percent of the domestic tourists and more than 85 percent of the foreign tourists visiting the state.

CHAPTER 5: ASSESSMENT OF POTENTIAL ENVIRONMENTAL AND SOCIAL RISKS & IMPACTS AND MITIGATION PLAN

5.1 Environmental and Social Risks and impacts of PMSIP

The proposed project will bring significant benefits to the local population in Ludhiana and Amritsar by shifting water supply from heavily Arsenic contaminated ground water to treated, safe surface water. While Components 1 and 3 of the proposed project have limited or no environmental risks, Component 2 of the project involves civil works that is limited to (a) construction of water intakes from canals; (b) construction of water treatment plants (including pumping stations); (c) laying of clean water transmission lines between WTPs and Overhead Service Reservoir (OSRs); and (d) construction of new OSRs and repairs of existing OSRs.

The adverse environmental impacts related to Component 2 activities include: (i) sludge from the WTPs during operation phase; (ii) emission of dust, noise, debris, waste products during construction; and (iii) health and safety of workers and traffic disruption during construction of WTPs and OHSRs. Potential adverse impacts due to land purchased for WTP in Amritsar would include adverse livelihood impacts on the households selling the land, impacts on agricultural laborers and other users of the land who may have to find alternative livelihoods or whose livelihoods will be partially affected.

The PMSIP activities will be a source of environmental and social impacts & risk and they will be limited and largely localized and temporary. The potential environmental impacts and risks for sub-projects and proposed mitigation measures are summarized in Table 5.1 below in reference to the World Bank's applicable ESSs.

Table 5.3: Environmental and Social Risks and Impact Mitigation Plan

ESS	World Banks Environmental and Social Standards	Risks and/or Impacts	M		Instruments applicable
1	Assessment and Management of Environmental and Social Risks and Impacts	 improving water supply in Amritsar and Ludhiana will involve tapping of water from existing irrigation canals, construction of WTPs (400 MLD and 600 MLD), additional storage reservoirs and replacement/ laying of new water distribution networks Abstraction of water from canal may have downstream impacts on other users like farmers, etc. 	s 2.	environment and social risks and impacts of the project in a manner consistent with the ESS and applicable National regulation Evaluation of allocation data and cumulative impacts	
	Labor and Working Conditions	 Staff handling and exposure to hazardous waste will cause occupational health, EHS risks. Influx of migrant labour, communicable diseases Gender based violence Conflict with local community Conflict of locals with security at site 		Personal Equipment EHS guidelines to be followed, trained and awareness among workers Provide first aid kit at all times in construction sites. Conduct health screening during induction; Regular training & awareness about health and safety Use clear markings and signage in all areas of construction sites Cordon off all waste storage and disposal sites adequately from the public Conduct gender analysis, establish grievance mechanism, and prepare labour management plan to addresses gender based violence and conflicts.	
3	Resource Efficiency &	1. Abstraction of water from Canals may		1. Consideration is to be made of the	To be

ESS World Banks Environmental and Social Standards	Risks a	nd/or Impacts	Mitigatio	on Measure	Instruments applicable
Pollution Prevention and Management		subsequently result in less water available for downstream users including farmers and other water users, specifically in the low flow months Cumulative impacts: Cumulative abstraction	2.	reduced canal flows due to the abstraction and the effects on existing downstream users Avoid indiscriminate burning of	included in ESMP
		can significantly further reduce flow in low flow	,	wastes at site to reduce air pollutior	
	0	months.	3.	Dispose wastes at least once a week	
	2.	Air pollution may arise from the indiscriminate open air burning during site clearance.	4.	Dispose all waste to an approved storage and dumpsite.	
	3.	Air pollution could also occur from using diesel powered generator sets and vehicles with poor	5.	Provide public awareness and information about upcoming work	
		or high emission rates. All these activities	6.	Certify vehicles with PUC	
		would negatively affect air quality.	7.	Segregate waste at each point of	
	4.	Dust & emission due to increase in traffic &		generation	
		congestions at Transmission line sites	8.	Store waste in appropriate	
	5.	Noise increase due to transport & machinery	-	bags/containers	
	6.	Improper waste management could lead to leachate produced flowing into surface waters	9.	Analyse and monitor intake water, upstream & downstream canal wate	
		and contamination could occurs	10.		I
	7.	Upstream pesticide usage in agriculture can		of wastes	
	•	find its way into supply water downstream	11.	· /	
	8.	There is an expected increase in waste	40	designated areas daily	
		generated from both WTP, OSR development &	12.	•	
	9.	transmission line laying. Waste generated on site if not managed		management plan in accordance with the National Laws & standards.	
	7.	properly could accumulate and become	13.		
		unpleasant sights to the area.	10.	treatment, drying, stabilizing and	
	10.	Generation of Sludge from WTP operations		final disposal. Sludge & other waste	
	11.	Ground water contamination from operational		storage/stockpile should be in	
		waste generation at WTP site		designated areas with on	
	12.	Waste dumped besides roads may intrude onto)	impermeable surface	
		the roads causing vehicular movement and			
					F 4

ESS	5 World Banks Environmental and Social Standards	Risks and/or Impacts	Mitigation Measure	Instruments applicable
4		 accidents. 13. Reduced visual aesthetics 1. Road safety during supply line construction 2. Traffic congestion 3. Increased traffic due to movement of materials, equipment's, etc 4. OSR - demolition accidents, debris, dust & noise 5. Impact on aesthetics 6. Accidents at construction sites 7. Being in Seismic Zone 4, the cities are vulnerable to Earthquake risk 8. Potential impacts from flooding 	 Dispose waste generated on-site at least once a week Store hazardous waste in impermeable containers Ensure demolition OSR is conducted under controlled environment Prepare a traffic management plan Prohibit access to the construction sites by any person having no work permits. Proposed site should be clearly marked and cordoned off any access be the public Ensure that WTP structures are earthquake resistance WTP structures to be above HFL level Ensure that OSRs to be earthquake resistance structure 	
5	ESS 5: Land Acquisition, Restrictions on Land Use and Involuntary Resettlement	 Required for WTP Borrowing & trenching may impact local community, common property, roads Squatters, Encroaches impacted on livelihood Damage to building & infrastructure, roads, common property during pipeline laying 	 Stakeholders Engagement. The RPF for the whole project and RAP including LRPs for Amritsar and Ludhiana will be prepared for resettlement and livelihood compensation aspects. For transmission pipeline laying there will be no displacement, but 	1. RPF 2. RAP 3. LRP 4. SEP 5. Proje ct GRM

economic impacts only. These will be

ESS World Banks Environmental and Social Standards	Risks and/or Impacts	Mitigation Measure	Instruments applicable
		 mitigated through RAP and its Entitlement Matrix implementation. 3. Identification of project affected persons, interested parties, Vulnerable groups 4. Public Consultations - feedbacks, disclosure, GRM, address E&S performance grievances by formal & informal process; Inspection panel 5. Prior informed on all activities 6. No forced eviction, best alternatives to involuntary resettlements 	
8 Cultural Heritage	 Chance finding of artefacts, structures, sach places Earthwork impact on structures Pipeline laying may damage, weaken struct 	2. Avoidance/Minimal damage to structures	1. To be included in ESMP, including chance findings if any
10 Stakeholders Engagement and Information Disclosure	 The PUGWSIP will include the construction WTP, laying of water transmission lines and development of OHSR and will immensely benefit the local population and in the sam time expose them to significate negative environment & social risks during the construction & implementation phase. As such, in order to have prior, informed so approval and mitigate the social implication stakeholder engagement, consultation, feedback is required 	 persons, interested parties, Vulnerable groups will be engaged, informed, record their views, suggestions & grievance and address the concerns. Project Grievance Mechanism by formal and informal process and 	

CHAPTER 6: FRAMEWORK PROCEDURES FOR ENVIRONMENTAL AND SOCIAL MANAGEMENT

This chapter contains a summary of the screening procedure, capacity building activities, ESMP and implementation budget. It also provides necessary procedures and tools for screening and assessing environmental and social impacts. The environmental and social assessments need to be carried out based on the provisions of the National laws and the relevant World Bank's Environmental and Social Standards. The Environment and Social Management Framework Procedure specifies measures for addressing the negative risks and impacts and for enhancing the beneficial impacts. In addition, organisational capacity and training requirements, required to check and ensure effectiveness of the plan throughout the lifecycle of the project, have also been discussed.

6.1 Environmental and Social Management procedures

The overall environmental and social management procedure is shown in the figure 6.1 below. After a sub-project has been developed with outline design and location/alignment options, screening of environmental and social risks can be done. This will help in the preparation of E&S instruments such as ESIA and ESMP. The recommendations from these E&S documents need to be incorporated by the detailed design team and also incorporated into the tender (bidding) documents. After selection of the contractor(s), site preparation activities will commence and at the same time ESMP implementation will begin. This will involve carrying out the proposed mitigation measures, monitoring and reporting activities for the sub-project.

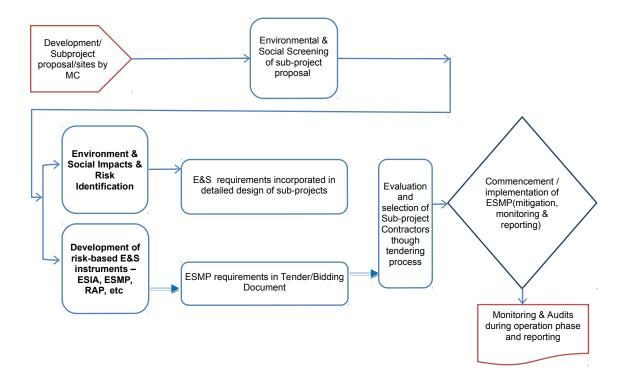


Figure 6.1 : Environmental and Social Management Procedure

6.2 Sub project Screening and Categorization

All sub-projects, including the OSR development, will require screening, which will be conducted by the Local Governments/MCs themselves, before submission to PMIDC. The environmental and social assessment will commence with the Environmental and Social Screening of proposed interventions. Screening formats are given in **Annex 1**. The scale of subproject activities is expected to be moderate to high in a few cases, although the anticipated impact is not expected to be unprecedented, diverse or complex. The impacts can be managed locally using environmental and social mitigation plan.

6.3 Approach to Categorization of Sub-Projects

Environmental and social risk screening and classification of sub-projects take into account relevant potential risks and impacts, such as:

- 1. the type, location, sensitivity and scale of the sub-project ;
- 2. the nature and magnitude of the potential E&S risks and impacts, including impacts on greenfield sites; impacts on brownfield sites including (e.g., rehabilitation, maintenance or upgrading activities); the nature of the potential risks and impacts (e.g. whether they are irreversible, unprecedented or complex); resettlement activities; presence of Indigenous Peoples; and possible mitigation measures considering the mitigation hierarchy;...construction risks..labor...stakeholder engagement...risk of conflicts...
- 3. the capacity and commitment of the Borrower to manage such risks and impacts in a manner consistent with the ESSs, including the country's policy, legal and institutional framework; laws, regulations, rules and procedures applicable to the Project sector, including regional and local requirements; the technical and institutional capacity of the Borrower; the Borrower's track record of past Project implementation; and the financial and human resources available for management of the Project;
- 4. other areas of risk that may be relevant to the delivery of ES mitigation measures and outcomes, depending on the specific Project and the context in which it is being developed, including the nature of the mitigation and technology being proposed, considerations relating to domestic and/or regional stability, conflict or security.

The outcome of the screening process is to categorize the sub-project in terms of its environmental and social risks. PUGWSIP sub-projects will be categorized as: High, Substantial, Moderate or Low based on ESSs of WB and as per National Regulation categories as: A, B1 & B2. Thus, considering potential environmental impacts and their significance, proposed sub-project interventions identified in the initial stage of implementation will be categorized into four levels

- 1. **High Risk** Projects with potential significant adverse social or environmental risks or/and impacts that are diverse, irreversible or unprecedented.
- 2. **Substantial Risk** Projects with potential moderate adverse social or environmental risks or/and impacts that are moderate in number, mostly irreversible and possible addressed through mitigation measures.
- 3. **Moderate Risk** Projects with potential limited adverse social or environmental risks or/and impacts that are few in number, generally site-specific, largely reversible and readily addressed through mitigation measures.

4. **Low Risk** - Projects with minimal or no adverse social or environmental risks or/and impacts, including certain financial intermediary (FI) projects with minimal or no adverse risks.

Subsequently, it is required to carry out environmental and social assessment (ESIA) which is materially consistent with the objective to manage potential environmental and social impacts commensurate to the scale and nature of the sub-project according to the World Bank's ESF. MC will identify, manage and mitigate environmental and social impacts based on the magnitude and nature of potential impacts. 6.4 Procedure for Impact assessment of project activities

The project will have overall positive impacts by providing and improving water supply to the households. It will certainly meet the ever-increasing demand of water that will bridge the gap between demand and supply. However, there will be some adverse potential environmental & social impacts due to sub-project activity during construction and project operation phases. During the construction phase, the impacts may be regarded as temporary or short-term.

6.4 Risk Significance Evaluation Matrix

Significance evaluation matrix as shown in Table 6.2. will be used to evaluate the significance of identified potential environmental impacts. This matrix includes criteria as discussed above to analyse the significance of impact. Colour codes have been given to signify the impact intensity.

Sub-Project		Procedures		Responsibility
Phase	High and Substantial Risk Projects	Moderate Risk Projects	Low Risk Projects	
Project Identification / Pre-Feasibility	Social and Environmental Screening of project (Annex 1)	Social and Environmental Screening of project (Annex 1)	Social and Environmental Screening of project (Annex 1)	PMU, PIU
	Consultations with key stakeholders (as per SEP)		Consultations with key stakeholders (as per SEP)	PMU, PIU
	Preparation of ToR for ESIA (outline provided in Annex)		Prepare preliminary ESMP (outline provided in Annex)	Prepared by PMU, reviewed and cleared by the WB
Feasibility Study / Design	Conduct ESIA (provided in Annex)	Conduct IEE/ESA and prepare ESMP	Update ESMP based on design	Prepared by Independent consulting firm, reviewed an cleared by WB
	Public consultations (as per SEP)	Public consultations (as per SEP)	ECOPs (provided in	PMU, PIU
	If required, prepare RAP following the RPF prepared for the project (sample in Annex). If required, prepare Cultural Heritage Management Plan.		Annex)	PMU, PIU, independent consultant PIU, MC, independent

 Table 6.1: Phase wise Procedures for different Risk categories of Projects

Sub-Project		Responsibility		
Phase	High and Substantial Risk Projects	Moderate Risk Projects	Low Risk Projects	
				consultant
Detailed Design & Tendering	Ensure Mitigation measures (from ESMP) are included in Design	Ensure Mitigation measures (from ESMP) included in Design	Ensure Mitigation measures (from ESMP) included in Design	PMU, PMU
	Ensure ESMP and LMP aspects are included in Bidding Documents	Ensure ESMP and LMP aspects are included in Bidding Documents		PMU
Construction Works	Implement and monitor ESMP	Implement and monitor ESMP	Implement and monitor ESMP	PMU, PMC
	Update ESIA (and ESMP) as required	Update IEE (and ESMP) as required	Update ESMP as required	PMU, MC, independent consultant
Post-Construction	ESMP Audit (by PMU)	ESMP Audit (self-audit by PMU)	ESMP Audit (self- audit by PMU)	PMU

6.5 Country regulation compliance

The legislations relevant for environmental impact assessment for proposed investments are listed in Chapter Four. Punjab State Impact Assessment Authority (SIAA), Department of Environment (DoE), under the Ministry of Environment, Forest & Climate Change (MoEFCC), are the regulatory body responsible for enforcing compliance & permitting. The emission standards and enforcing is conducted by CPCB & Punjab SPCB. It is the responsibility of the PMIDC as a proponent to conduct an EIA of sub-projects, if required, the responsibility to review EIAs for the purpose of issuing Environmental Clearance Certificate rests with MOEF&CC.

Table 6.2: Typical Environmental and Social Framework Management Plan

Project Activity	Potential/Expected Environmental & Social Risk and Impacts	Proposed Mitigation	Institutional Responsibility	Monitoring Duration (Start-End)	Indicator Parameter	Frequency of monitoring	Location	Record Keeping
Project Phase:	Construction							
Acquisition of land for WTP, etc		The process to be followed for voluntary transactions, including and how those will be compensated to potential sellers will be as per and consistent with ESS5 principles. The term and condition should be transparent and mechanism to monitor the compliance should be put in place. The agreed compensation amount should not be lower than what is available under eminent domain to ensure fair compensation under voluntary land transaction. The seller To mitigate the risk under this approach, the voluntary land transaction should be completed and land transferred in favor of Government prior to invitation of bids. Separate RPF for the project and RAP for Amritsar will be prepared	Implementing Agency	Prebid	As per ESS5		WTP, tanks	IA

		to cover the potential land acquisition and resettlement impacts.						
Site Clearance (clearing of	Potential increase in soil erosion	Restrict site clearance to the required extent as part of the design	Planners	From commencement of Site Clearance	Site Clearance Area (m2)	During each phase of the project	Project Area	Daily logbook stating clearance done
the site so that it becomes accessible for further works)	Vegetation loss (mainly grass/shrubs but also possibly some trees) in Transmission line route & OHSR sites	Preserve trees, if present, as far as practicable	Primary: Construction I/ C Secondary: Planners	Activities till end of site clearance activities	Vegetation Loss Area (m2)	During phases of the project requiring clearance of vegetation	Project sites	Map and list of trees and vegetation at the site prior to commencement of field activities; details of trees / vegetation being cut (if any)
	Waste generation (vegetation as well as boulders / stones)	Segregation of wastes Utilization of boulders / stones as construction materials or for cut and fill Dispatch of vegetation for further utilization	Construction I/ C		Waste type, quantity generated	Daily	Project site area being cleared	Storage, reuse or disposal proof (manifests)
	Air Pollution due to vehicular movement, and dust emissions from debris stockpiles	Water sprinkling Compaction of soil Covering of debris and waste stockpiles Ensure well maintained vehicles Ensure reduced idling time for vehicles Barricading of portion of site where work is being carried out Ensure that trucks plying in the area are loaded to	Primary: EHS Supervisor Secondary: Construction I/ C		Air: PM2.5, PM10, PM2.5, SO2, NOX and CO	Air: Once a week for 48 hours continuously	Air: 100 m from the edge of the clearance area	Keeping record water quantity used for sprinkling, By keeping record of air monitoring analysis results

	Noise from vehicles, Clearing and cutting activities	rated capacity optimize number of trips Barricading of portion of site where work is being carried out Operations to be carried out during the day time only Equipment and vehicles to be operated as per standard noise level (<85 dB(A) at 1.5 m from source) Ensure that trucks plying in the area are loaded to rated capacity optimise number of trips	Primary: EHS Supervisor Secondary: Construction I/ C		Noise: dB(A) Leq (night) and dB(A) Leq (day)	Noise: 24 hours, once a week	Noise: At the site nearest to the location where works are going on	Record of noise monitoring analysis results
	Water pollution (of the canal) due to intake point site clearance activities	Suitably manage the solid wastes, debris generated as per regulatory requirements	Contractor		SS, pH, TDS, COD, BOD, Chloride, Sulphates, O & G	Water Pollution: Once in a week	Water: At the intake project site wherever the works are going on	Water quality records
Intake Point Development in Canal	Aquatic and canal bottom impact	Construction of temporary separation/isolation walls will reduce impact.	Project I/C Civil works	From commencement of Intake point				
	Water pollution (of the Canal) due to Intake point development activities	Suitably manage the solid wastes generated from the construction activities as per regulatory requirements Prevention of washing and cleaning by workers during construction in the canal	Primary: EHS Supervisor Secondary: Construction I/ C	development till end of activities	SS, pH, TDS, COD, BOD, Chloride, Sulphate, O & G	Water Pollution: Once in a week	Water: At the project site where Upstream & downstream	Random checking around river side By keeping record of surface water sample analysis results
Mobilization of Construction Equipment	Congestion and risk of accidents due to increase in vehicles and machines, and	Stage delivery of required materials and equipment Store all construction equipment and materials	Primary: EHS Supervisor Secondary: Construction I/	From commencement of transportation till end				Trained staff for traffic management and control

and	traffic	at "off road" sites	С				
Materials		Post signs along the roads	~				
		Move heavy machines only					
		early mornings and late					
		evenings					
	Air Pollution due to	Water sprinkling	Primary: EHS	Air: PM2.5, PM10,	Air:	Air:	Air quality
	vehicular	Ensure well maintained	Supervisor	PM2.5, SO2, NOX	Once a week	100 m from	records
	movement, and	vehicles	Secondary:	and CO	for 48 hours	the edge of	Tecorus
	dust emissions	Ensure reduced idling time	Construction I/		continuously	the	
		for vehicles	Construction //		continuousiy	clearance	
		Barricading of portion of	L				
		- ·				area	
		site where loading and					
		unloading carried out					
		Ensure that trucks plying in the area are loaded to					
		rated capacity optimize					
		number of trips					
		Dry and dusty materials					
		stored in sealed containers					
		or prevented from blowing					
		Material will be covered					
		during transportation					
		except iron rods, pipes,					
		steel					
		Traffic controlled by					
		trained staff					
	Noise from	Barricading of portion of	Primary: EHS	Noise: dB(A) Leq	Noise:	Noise: At	Maintain
	vehicles, power	site where loading and	Supervisor	(night) and dB(A)	24 hours, once	the project	register for
	sources (DG sets)	unloading is being carried	Secondary:	Leq (day)	a week	boundary	working hours
	and trenching	out	Construction I/			nearest to	Trained staff for
	activities	Installation of equipment	С			the location	traffic
		with noise enclosures				where	management
		(mufflers) as far as possible				works are	and control
		Operations to be carried				going on	Noise data
		out during the day time					
		only					
		Equipment and vehicles to					
		be operated as per					

		manufacturer's maintenance schedule Traffic Signage will be placed at several places within premises						
WTP Construction	Soil Pollution due to Construction materials especially cement should not spill on soil as it is highly alkaline and may deteriorate soil Pollution on adjacent land parcels	Spillage should be controlled by using tarpaulin Reuse in reclaimed area, stored separately.	Primary: EHS Supervisor Secondary: Construction I/ C	From commencement of construction activity to till end of construction	pH, Exchange Sodium Percentage	Soil Sample collection : Once in a month	Soil: 100 m near site	By keeping record of Soil analysis result
	Water Pollution due to construction material spill and leakages to ground water	Reuse in reclaimed area, stored separately.	Primary: EHS Supervisor Secondary: Construction I/ C		SS, pH, TDS, COD, BOD, Cloride, Sulphate, O & G, Turbidity, Alkalinity	Water Pollution: Once in a week	Water: At the project site wherever the works are going on	By keeping record of Surface Water analysis result
	Air Pollution due to vehicular movement, and dust emissions	Water sprinkling Ensure well maintained equipment's Ensure reduced idling time for vehicles Barricading of portion of site where loading and unloading carried out Ensure that trucks plying in the area are loaded to rated capacity optimise number of trips Dry and dusty materials	Primary: EHS Supervisor Secondary: Construction I/ C		Air: Pm2.5, PM10, PM2.5, SO2, NOX and CO	Air: Once a week for 48 hours continuously	Air: 100 m from the edge of the clearance area	Air quality records

	Noise from vehicles, power sources (DG sets) and other activities	stored in sealed containers or prevented from blowing Material will be covered during transportation except steel, iron, pipes, etc Traffic controlled by trained staff Barricading of portion of site where loading and unloading is being carried out Installation of equipment with noise enclosures (mufflers) as far as possible Operations to be carried out during the day time only Acoustic Enclosure will be provided around D.G. Set Proper Traffic Signage will be placed at several places within premises	Primary: EHS Supervisor Secondary: Construction I/ C	Noise: dB(A) Leq (night) and dB(A) Leq (day)	Noise: 24 hours, once a week	Noise: At the project boundary nearest to the location where works are going on	Checking commencement time and end time of machineries Noise monitoring analysis results
Influx of construction workers	Risk of Communicable Diseases increased pressure for water Health and safety issues Workers at risk from accidents Environmental, health & safety issues	Contractors should be encourage to recruit locals; Initial screening of workers health f Provide camp clinics and regular screening for infection Provision of drinking water and sanitation facility Follow Occupational Health and Safety Plan, prescribed work safety measures; Workers must be informed of risks at workplace, Minimize hazards at the	Contactor				Record of incidents

	 workplace, Use signage and barricades at risky sites, Ensure proper transportation, storage of hazardous, materials, Maintain record of accidents, Personal Protective Equipment's (PPEs) such as helmets, ear plugs and safety goggles shall be provided to the construction workers as per their job profile and its usage shall be ensured and supervised. First Aid room with First Aid Kit will be provided and basic first aid training to supervisors will be given. There will be a Doctor on call whose number will be circulated with all workers. Safety Harness or scaffoldings will be used during work on height Effective gender mainstreaming, GBV impacts , accessing project benefits to vulnerable and disadvantaged groups will be explored as part of ESIA process and mitigation measures will be proposed 					
Water Pollution :	process and mitigation	Primary: EHS	SS, pH, TDS, COD,	Water	Water: At	Water sample

	water quality impact due to waste generation from construction camps	equipment / vehicles / clothes directly on the canal & local water bodies Set up a suitable water collection, treatment and storage facility for the construction phase to supply water for construction. Provide suitable sanitation facilities to all personnel staying at the site . Establish and maintain a wastewater treatment plant that ensures that discharged water meets norms set by the local authorities Re-use treated wastewater for sprinkling of flushing purposes Suitably manage the solid wastes generated from the	Supervisor Secondary: Construction I/ C		BOD, Cloride, Sulphate, O & G	Pollution: Once in a week	the project site wherever the works are going on and at the inlet and outlet discharge point of treatment plant	analysis result
		wastes generated from the waste water treatment facilities as per regulatory requirements						
OHSR development	Air Pollution due to vehicular movement Demolition of old reservoirs	Traffic controlled by trained staff Appropriate stack height will be provided if DG set is used as power back up	Local administration	On regular basis as per describe for each parameter	Air: PM2.5, PM10, PM2.5, SO2, NOX and CO	Air: Once in a six months	Air: Site	By keeping record of Air monitoring analysis results
	Noise Pollution due to vehicular movement and Labour activities	Traffic controlled by trained staff Acoustic Enclosure will be provided around D.G. Set if used Proper signage for entry,			Noise: dB(A) Leq (night) and dB(A) Leq (day)	Noise: 24 hours, once in a six month	Noise: Site	By keeping record of noise monitoring analysis results

		exit & vehicle's parking No horns in sensitive zones						
	Visual Aesthetics, Restriction to movement, traffic	Prior, transparent information disclosure, schedule of work Traffic management, Alternate routes Barricading of construction sites Grievance resolving	Primary: EHS Supervisor Secondary: Local Administration & Construction I/C	Regular checking and taking feedback from local community		Regular inspection	Site & surrounding	Feedback & Grievance records
	Soil Pollution due to improper demolition, construction/solid waste management	The solid waste/debris will be segregated The recyclable waste will be sold off to authorized recyclers and the biodegradable waste, if any, will be collected and disposed as per local norms	Local administration		Exchange Sodium Percentage, Electric Conductivity			By keeping record of solid waste segregation and disposal. Soil data
Clean Water Transmission	Air Pollution due to trenching , borrowing, top soil removal storage, vehicular movement, traffic congestion, wind- blown dust	Prior information to local community & feedback mechanism Water sprinkling Ensure well maintained equipment's Ensure reduced idling time for vehicles Barricading of portion of site where loading and unloading carried out Soil management, cover & prevent spillage on road Dry and dusty materials stored in sealed containers or prevented from blowing Material will be covered during transportation	Primary: EHS Supervisor Secondary: Construction I/ C	From commencement of construction activity to till end of construction	Air: PM2.5, PM10, PM2.5, SO2, NOX and CO	Air: Once a week for 48 hours continuously	Air: 100 m from the edge of the clearance area	Air quality records

	Noise from vehicles, power sources (DG sets if used) and labour	except steel, iron, pipes, etc Traffic controlled by trained staff Barricading of portion of site where loading and unloading is being carried out	Primary: EHS Supervisor Secondary: Construction I/		Noise: dB(A) Leq (night) and dB(A) Leq (day)	Noise: 24 hours, once a week	Noise: At the project boundary nearest to	Checking commencement time and end time of
	other activities	Installation of equipment with noise enclosures (mufflers) as far as possible Operations to be carried out during the day time only Acoustic Enclosure will be provided around D.G. Set Proper Traffic Signage will be placed at several places within premises	C				the location where works are going on	machineries Noise monitoring analysis results
	Visual Aesthetics, Restriction to movement, traffic	Prior, transparent information disclosure, schedule of work Traffic management, Alternate routes Barricading of construction sites Grievance resolving	Primary: EHS Supervisor Secondary: Local Administration & Construction I/C	Regular checking and taking feedback from local community		Regular inspection	Site & surrounding	Feedback & Grievance records
Incomplete removal of Project/ construction materials	Risk of soil, water, waste impacts from residuals left after project completion	Clean-up of all worksites/work camps after project completion	Contactor			Site Inspections		
Project Phase:	Operation							
WTP	Water pollution due to runoff of WTP effluent into surface water	Suitably manage the WTP effluent, solid wastes, debris generated as per regulatory requirements	O&M Staff/ Operator/ PIU		SS, pH, TDS, COD, BOD, Chloride, Sulphates, O & G	Water Pollution: Once in a week	Water: ETP analysis, inlet & outlet	Water quality records

						1	1	
	bodies							
	Runoff from solid							
-	waste storage							
	Sludge generation,	Solid & hazardous wastes	O&M Staff/		pH, TDS, Chloride,	Every month	Site well,	Water quality
	Ground water	to be handled, identified	Operator/ PIU		Sulphates, Heavy		nearby wells	records
	contamination by	segregated, stored,			metals, Organics			
	percolation of	transported & disposed as						
	solid/ hazardous	per the National						
	waste dumps	regulation, MoEFCC CPCB						
	leachate	guidelines						
		Storage of hazardous						
		wastes, sludges on						
		impermeable material &						
		isolated						
	Air Emission and	Disaster Management	Operating	Regular checking &	Leak test	Every week	Refill	Checking
	Community risk	Plant & Emergency	Unit/ Local	maintenance	parameters		system,	records
	due to Chlorine	Preparedness	administration				Storage	
	leakage						tanks &	
							delivery	
							system	
	Downstream	Estimation of different	IA, irrigation	Flow check	Flow rate	Quarterly/lean		
	impact due to	competition users	Dept.	downstream,	downstream	season		
	extraction of water	downstream including for		allocation/abstraction				
		irrigation, and to maintain		data, spl. During lean				
		flow sustainable even after		seasons				
		projected population and						
		water supply till 2055						

6.6 Monitoring Frequency

Contractor EHSS Officers would be on site on a daily basis or otherwise defined in the ESMP's mitigation measures to inspect active work sites and verify compliance with all applicable mitigation measures for the work phase. PIU Environmental and Social Experts shall monitor the site on a quarterly basis during civil works or more frequently if the risk profile warrens it. More frequent monitoring may be conducted if needed to ensure compliance with the mitigation measures and resolution of any issues that are noted.

6.7 Project and Activity Reporting

Reporting system for the suggested monitoring programme operates at two levels:

- 1. Reporting for environmental condition indicators as well as environmental and social management indicators
- 2. Reporting for operational performance indicators at the level of PIU

Environmental and social monitoring will involve regular checking of the environmental and social management issues to be detailed in the ESMP and to ascertain whether the mitigation measures are achieving their objectives, according to the ESMP, with the progress of the works. It will provide the necessary feedback for Project management to keep the programme on schedule. The Contractor, PMC and ESMU operate the reporting system for environmental and social conditions and management indicators. The reporting system is presented in Table 6.3. Reporting formats for Contractors have been prepared, which will form the basis of the implementation by the Contractor and monitoring by the PMC and ESMU. The list of reporting formats prepared for the Project is presented in Table 6.4. Detailed format will be provided in ESMP

- 1. The reporting system will start with the Construction Contractor who is the main executor of the implementation activities. The Contractor will report to the Project Management Consultant, who in turn shall report to the PIU.
- 2. The Contractor will submit quarterly ES compliance reports along with formal quarterly reporting to the PMC.
- The PMC will submit separate quarterly ES monitoring reports to PIU in addition to submission of the summary of the activities of the month in the formal monthly report including any deviations and corrective actions
- 4. PMC will be responsible for the preparation of the targets for identified non-compliances.
- 5. Solutions for further effective implementation may also emerge as a result of the compliance monitoring reports.
- 6. Environmental Management Compliance Certificate will be issued by Environment Specialist of PMC during the submission of each Interim Payment Certificate (IPC). This certificate will be based on compliance status of environmental measures during that tenure for which IPC has been produced.
- 7. Photographic records will be kept, to provide useful environmental monitoring tools. All material source locations, debris disposal locations, construction, trenching locations, Construction camp locations, etc. will have a complete photographic record. Photographs for all these establishments will be taken prior to establishment activities begin, during the establishment and operation process and after rehabilitation. The record will be submitted to PMC half yearly and will also be availed to PMC, as and when required.
- 8. A full record of construction activities will be kept as a part of normal Contract monitoring system.

9. The operation stage monitoring reports may be annual, provided the Project ES Completion Report shows that the implementation was satisfactory.

This reporting will be as follows:

- 1. Reporting by the Contractor to the PMC.
- 2. Reporting by PMC to PIU (AMC).
- 3. Reporting by PIU (MC) for the information of all interested parties, including PMU (PMIDC).

Table 6.3: Reporting System

	Contractor	Project Ma Consu	-	Int PIU		World Bank (WB)	
Items	Implementation & Reporting to PMC	Supervision	Reporting to PIU			Desired Supervision	
Construction Stage							
Monitoring of WTP/ OHSR Construction Site Trenching/Pipeline Route and Construction Camp	Before start of work	Regular	Monthly		Quarterly	Quarterly	
Pollution Monitoring	As required	As required	Quarterly	Quarterly	Quarterly	Quarterly	
Debris Disposal Area	Weekly	Regular	Monthly	Quarterly	Quarterly	Quarterly	
Monitoring of Enhancements	Implementation	As required	Quarterly	Quarterly	Quarterly	Yearly	
Tree Cutting	-	-	-	Quarterly	Quarterly	Yearly	
Operation Stage							
Pollution Monitoring				As per monitoring plan	-	-	

Table 6.4: Summary Details of Reporting Formats

Format	Item	Stago	Contractor	Project Management Consultant (PMC)	
No.	item	Stage	Implementation & reporting to PMC	Supervision	Reporting to PIU
MF 1	Approval of Construction Camp/ WTP/OHSR Site/ Pipeline Row and its Management Plan		One Time	One Time	One Time
MF 2	Construction Camp and Site Management	Construction	Monthly	Regular	Quarterly
MF 3	Pollution Control and Construction sites	Construction	Monthly	Regular	Quarterly
	Pollution Monitoring	Construction and Operation	-		Quarterly
MF 4	Vehicles and Pollution Control	Construction	Monthly	Regular	Quarterly
MF 5	Details of the DG Sets and Pollution Control	Construction	Monthly	Regular	Quarterly
MF 6	Working at Canal & Pollution Control	Construction	Monthly	Regular	Quarterly
MF 7	Details of Water Extraction	Construction	Monthly	Regular	Quarterly
MF 8	Details of Personal Protective Equipment	Construction	Monthly	Regular	Quarterly
MF 9	Status of Consent for Water Extraction	Construction	Quarterly	Quarterly	Quarterly
MF 10	Deviations and Corrective Actions	Construction	_	Monthly	Quarterly

Format	ltem	Stage	Contractor	Project Management Consultant (PMC)	
No.	item		Implementation & reporting to PMC	Supervision	Reporting to PIU
	Implementation of Enhancement Measures for Cultural Properties, Water Harvesting Structures	Construction	Monthly	Regular	Quarterly
RF 12	Grievance Redressal Mechanism during Construction	During Construction	Monthly	Regular	Quarterly
RF 13	Work Force Management	During Construction	Monthly	Regular	Quarterly
RF 14		During Construction	Monthly	Regular	Quarterly
RF 15	Road Safety Measures	During Construction	Monthly	Regular	Quarterly
RF 16	Accidents Reporting	During Construction	Monthly	Regular	Quarterly
RF 17	Monthly Reporting	During Construction	Monthly	Regular	Monthly (as an ANNEX to progress report)

The Environment Specialist of PMC can make required changes in the formats of ESMP to ensure effective reporting of environmental issues. For making any required changes in the frequency of reporting and change in the contents of the report for effective and simple for implementation and monitoring, PMC should discuss the reporting formats with the Contractor and PIU. This will not only ensure that the environmental provisions are addressed but also link the satisfactory compliance to environmental procedures prior to approval of the Interim Payment Certificate (IPC) by the Engineer. In the regular monthly meeting, the environmental aspects should also be discussed and the staff responsible for the implementation of the environmental management from the Contractor, PMC should also be present.

6.8 Disclosures of E&S Instruments

The ESMF has been developed using desktop studies, project details studies, secondary baseline data analysis, preliminary field visit and discussion with project stakeholders and other interested parties. . Copies of this ESMF, like other E&S instruments (such as ESIAs/ESMPs) that would be prepared for this project and all its sub-projects will be made available to the public by the PMIDC, MCL, MCA. The PMIDC will disclose the ESMF as required by the World Bank Disclosure Policy. Copies of other E&S instruments (such as ESIAs, ESMP, SEP, LMP, RAP) should be disclosed in a similar manner. Table 6.5 below outlines documents to be disclosed.

Table 6.5: Disclosure of E&S Instruments

S/N	TOPIC	DOCUMENTS TO BE	PROJECT	FREQUENCY	MEDIA
		DISCLOSED	PHASE		

1	Stakeholder	Minutes of formal	Pre-appraisal	Within two weeks	PMIDC, PMSIP
	Engagement/Public Consultation	public consultation		of meeting	Website if available, Local government,

 2
 Environmental & Social
 ESMF, Report & Implementation Prior to awarding
 PMIDC, PMSIP

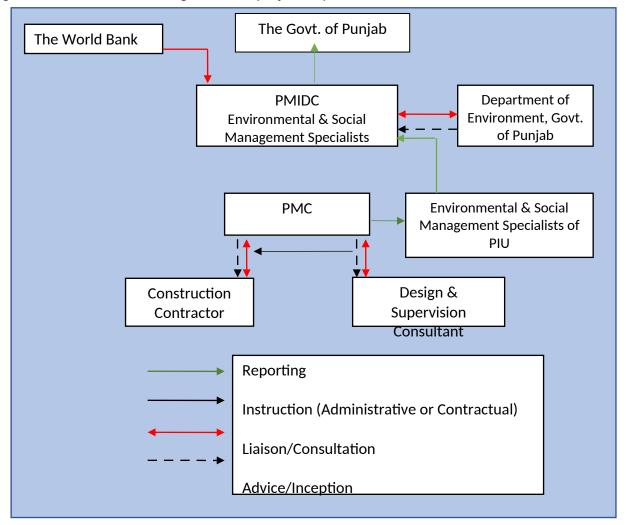
 Management
 Environment and
 works and to
 Website if available,

 Social Management
 remain on website Local government,
 Plans (ESMPs)

CHAPTER 7: INSTITUTIONAL ARRANGEMENT

7.1 Institutional Arrangement in project implementation

The key institutions relevant for ESMF implementation are shown in the below figure. Reporting, instructions, liaison/consultation and advice/inspection channels are also shown. PMU/PIU/PMC of the project has the most important role for ESMF implementation and updating





7.2 Key Institution Roles and Responsibilities

PMIDC is the State Level Institution that implements urban reforms and investment programs. Consistent with this role, PMIDC will act as the nodal agency and Project Management Unit (PMU) for this Project and will be responsible for implementing relevant environmental and social standards under the current project. It will also also be responsible for supporting Municipal Corporations (MCs) in implementing environmental and social management at the city level.

Discussion with Officers of PMIDC and MCs shows that there is no clearly defined institutional setup to supervise and manage the environmental and social activities under the project. The present capacity of PMIDC and Municipal Corporations to manage E&S risks and impacts is limited. While both cities are currently implementing urban reforms and infrastructure development schemes like Smart Cities Mission (SCM) and AMRUT and they employed part- time environmental and social experts to manage E & S risks, the overall capacities to manage E&S impacts remain weak. Neither PMIDC nor MCs has experience with World Bank Financed Project. It is envisaged that both the PMIDC and MCs will augment their capacities for managing E&S impacts and risks as part of project preparation, with the support being provided by the SCM, project under the MCs in the two cities. A PMU is proposed to be established in PMIDC and PIUs in the cities within 30 days of the project effectiveness to strengthen subproject preparation and implementation, including hiring of environmental and social specialists. It is expected that such specialists will be hired locally. The composition E&S specialists in PMU and PIUs will be decided after deeper institutional assessment is conducted as part of project appraisal. The findings will be incorporated in the ESCP.

S.No.	Organization	Responsi	ibility
1	World Bank	1.	Review, approve and disclose ESMF, ESCP, ESIA, ESMP on WB's website.
		2.	Review and approve RPF, RAP, SEP, LMP.
		3.	Conduct implementation support and supervision missions in order to ensure
			that the Project is in compliance with WB ESF requirements and standards.
2	PMIDC (PMU)	1.	Prepare and implement the ESMF and submit for Bank approval
		2.	Disclose the ESMF on PMIDC, PIU website.
		3.	Prepare ESMPs according to ESMF
		4.	Perform the quality control and review of ESMPs.
		5.	Perform inspections of the implementation of ESMPs, make recommendations
			and decide whether additional measures are needed.
		6.	In case of non-compliance, ensure that the agreement with beneficiaries and
			procurement eliminates the noncompliance and inform the WB about the
			noncompliance and follow up.
		7.	Prepare, update and implement a Stakeholder Engagement Plan (SEP) that
			considers vulnerable groups in addition to paying attention to the gender
			aspect of the Project.
3.	Construction	1.	The contractor shall develop site specific ESMP before construction, as part of
	Contractor		their method statement and submit to PIU for reviewing and approval;
		2.	The contractor has to submit a monthly report on E&S issues, mitigation, and
			results throughout the construction period. In case of unexpected problem, the
			contractor will consult PIU and PMC;
		3.	Ensure that the construction work will complied with the approved EIA/EMP
			and the site EMP;
		4.	Control and minimize environmental impacts;
		5.	Ensure that all staff and workers understand the procedure and their tasks in
			the environmental management program;
		6.	Ensure environmental hygiene.
4.	City ULB (PIU)	1.	In order to effectively manage ESMP implementation, an ESMP management
			team will be established and made operational after awarding the contract to
			contractor.
		2.	Project Director will be the head of team and will be assisted by the PMC.
		3.	Hold consultation meetings and prepare and distribute leaflets or other

S.No.	Organization	Responsibility
	·	informative documents to inform communities.
		4. Set up a multi-level GRM, monitor and address grievances related to the
		project under specified timelines.
5.	Project	1. Responsible for monitoring the contractor's activities and to ensure adequate
	Management implementation of the ESMP by contractor.	
	Consultants	2. Providing guidance to the PMU regarding any environmental and social issues
	(PMC)	which may arise during pre-construction and construction phase.
		3. Keep track of contractor's day to day activities, their commitment for
		implementation of ESMP, quality of work, adherence to safety guidelines and method
		statements.
		4. Review the Environment Management Action Plan (EMAP) submitted by
		contractor and should check adequacy as per the ESMP for this project. This EMAP
		should be amendable and can be updated time to time by PMC
		5. Evaluate Safety, Health and Environmental (SHE) plan covering various construction activities, health of workers/ laborers to be submitted by contractor for
		each activity. This plan should include evacuation plan, emergency management $\&$ response plan
		6. Ensure that all construction and site vehicles should abide by the latest
		emission norms of the country.
		7. Monitor that all workers & labor of contractor should have valid ID cards to assess the site.
		8. Monitor that adequate safety trainings are being given to the workers,
		adequate mock drills are conducted at site by contractor, availability of emergency evacuation plan, emergency assembly area, availability of certified first aid trainer at all
		the construction site
		9. Recommend to the PMU to take punitive action in non-compliance of ESMP & SHE Plan

7.3 Training and Capacity development

PIU should ensure that the job specific training and EHS Induction training needs should be identified based on the specific requirements and existing capacity of site and project personnel (including the contractors and sub-contractors). Special emphasis shall be placed on traffic management, stakeholder's engagement and grievance redressal. General environmental awareness shall be increased among the project's team to encourage the implementation of environmentally sound practices and compliance requirements of the project activities. This will help in minimizing adverse environmental impacts, ensuring compliance with the applicable regulations and standards, and achieving performance beyond compliance. The same level of awareness and commitment shall be imparted to the contractors and sub-contractors prior to the commencement of the project.

Environment and social management training programmes shall be conducted to ensure effective implementation of the management and control measures during construction and operation of the project. The training programme shall ensure that all concerned members of the team understand the following aspects:

- Purpose of action plan for the project activities;
- Requirements of the specific Action Plans
- Understanding of the sensitive environmental and social features within and surrounding the project areas;
- Aware of the potential risks from the project activities.

- A basic occupational training program and speciality courses shall be provided, as needed, to ensure that workers are oriented to the specific hazards of individual work assignments.
- Training shall be provided to management, supervisors, workers, and occasional visitors to areas of risks and hazards.
- Workers with rescue and first-aid duties must receive dedicated training so as not to inadvertently aggravate exposures and health hazards to themselves or their co-workers.
- Through appropriate contract specifications and monitoring, the employer shall ensure that service providers, as well as contracted and subcontracted labour, are trained adequately before assignments begin.

The training programme will be implemented as per training modules provided in ANNEX 6. These training programme are not part of the Contractors plan and estimates but will be a part of the project cost that includes institutional strengthening, capacity building and training. Training module can be changed during construction phase based on requirements by ESMU. The basic objective of giving training to different Stakeholder is to enhance their capabilities for implementation of Environmental Management and Monitoring Plan. It is recommended that training be given at least 4 times both off-site and on site.

- 1. Before Start of Construction Work
- 2. During Construction
- 3. Before demobilization of Contractor
- 4. After Construction before Start of Monitoring

7.4 Estimated Budget for Implementing the ESMF

Necessary budgetary provisions must be made for implementing environmental and social measures of sub projects as part of the ESMF. This enables preparedness for financial requirements and allows early planning and appropriate budgeting. Each sub project includes the environmental management costs other than good engineering practices and cost of environmental and social monitoring. It is estimated that the cost of implementing the ESMF is **dollars Six Hundred and Ten thousand (USD 610,000) – an equivalent of four crores and thirty three lakh and ten thousand India rupees (INR 4,33,10,000)**. The breakdown is shown in Table 7.3 below

S/N	ITEM	RESPONSIBILITY	COST BREAKDOWN	ESTIMATE (US\$)	ESTIMATE (INR)*
1	Mitigation	Contractors, MC		175,000	1,24,25,000
2	Management	State/PMIDC steering committee	^g 5% of Mitigation Cost	75,000	53,25,000
3	Capacity Building	PMIDC, MCL, MCA		200,000	1,42,00,000
4	Preparation ESIA/ ESMP etc	of Consultant	This estimation includes cost for reconnaissance survey, field studies, public consultations and report preparation etc	100,000	71,00,000
5		Sub Tota	d	550,000	3,90,50,000
6		Contingenc	y 10% of Sub Total	55,000	3,90,500
			TOTAL	610,000	4,33,10,000

Table 7.2: Summary of indicative budget breakdown and responsibility of the cost for implementing the ESMF instruments

* Conversion at 1USD= INR 71.00

CHAPTER 8: STAKEHOLDER ENGAGEMENT AND GREVIANCE REDRESSAL MECHANISM

At State level, the PMIDC is responsible for coordination of PUGWSIP and while at the City level, similar responsibilities lie with the Municipal Corporations of Ludhiana & Amritsar. Therefore, the PIU of the two participating cities will have the responsibilities of engaging stakeholders in the sector within their various cities.

8.1 Objectives

This framework is designed to achieve effective stakeholder involvement and to promote greater knowledge, awareness and better understanding of project and project goals. This is in a bid to ensure the project is carried out effectively within budget and agreed timelines.

The following principles should be at the forefront of the Local authority when carrying out consultations

- 1. Promotion of easiest means and modes of communication;
- 2. Openness to the true state and plan of the PUGWSIP;
- 3. Ensuring effective and deep-rooted involvement of all stakeholders in the development of the project;
- 4. Helping and increasing relevant stakeholders understanding of the project implementation processes;
- 5. Using all strategies and techniques that provide prompt and adequate opportunities for all stakeholders to get involved in the project; and
- 6. Evaluating the effectiveness of the engagement plan against the expected outcomes.

8.2 Stakeholder Identification

For the PUGWSIP, stakeholders shall be defined as every individual, institution and group that has an interest in the successful planning and subsequent execution of this project and those that might put at risk or affected by the project. There must not be discrimination between those likely to be positively affected by the project and those that are likely to be negatively affected. Rather a harmonious consultation must be on the front burner.

During preparation of the ESIA and ESMF under the present study, all the stakeholders will be primarily synthesised into two categories that have been identified as:

- 1. Project-affected parties: those who are or likely to be affected by the project, and
- 2. Other interested parties: who may have an interest in the project and who could Influence the opinions of affected parties either positively or negatively, or affect the implementation process or the sustainability of the project's outcomes

Project-affected parties

The city municipal area will be exposed to potential risk and impacts due to the project implementation. Therefore, there will be negatively affected local communities, either directly or indirectly. They will constitute the project affected parties.

Other interested parties

The projects' stakeholders including local people, BPL families on or close to transmission ROW, land owners, house owners, civil society organizations, locally active NGOs, government officials, farmers, transport owners, women and vulnerable groups, squatters, encroachers, hawkers, etc. will be impacted during construction of the project directly or indirectly due to Labour influx and other activities.

Table 8.4: Stakeholder Identification

AFFECTED PARTIES	IDENTIFICATION METHOD
Project affected parties	1. Identify the local government areas that falls within a 500 meter radius of the proposed health facility and along the transmission line ROW
	2. Use already identified individuals to identify other individuals and groups
	3. Use identified groups to access other groups and individuals
	4. Review of available data to assess relevant individuals and groups
Other interest parties	5. Identify pivotal individuals or groups through formal groups, local clubs, community halls and religious places
	6. Be aware of similar groups or individuals including slum dwellers, BPL households and others
Disadvantaged / vulnerable individuals or groups	Vulnerable individuals or groups who often do not have a voice to express their concerns or understand the likely project impacts

Approach to identification of vulnerable and disadvantaged groups to benefit from positive benefits of the project – Identification of vulnerable and disadvantaged groups along the transmission pipeline route, record type and numbers, type of vulnerability expected – consultation, them according to type, namely, BPL households, those living in slums, etc. Follow up consultations with other groups/individuals can be considered as vulnerable and disadvantaged in the context of project based on the views from stakeholders.

8.3 Information Disclosure and Consultation

A combination of mixed methods of information disclosure and consultation process will be adopted at this stage of ESIA preparation. The methods used in the consultation process will be: (i) Key Informants Interview (KII),

(ii) Public Consultation,

(iii) Focus Group Discussion (FGDs) and

(iv) Walk in Interview during Survey.

During the stakeholder consultation the people will be informed about:

- 1. PUGWSIP, Water Supply Improvement interventions, project background;
- 2. The project design and intervention with objectives and outcome;
- 3. The people were informed about the ESF of World Bank 2018, GoI land Acquisition Act of 2013, provisions of compensation as per GoP regulations and the compensation and assistance therein and asked suggestion for improvement so that their suggestions can be incorporated by the implementation agency for the proposed PUGWSIP;

- 4. Likely positive and negative impacts of the project implementation
- 5. Proposed safety measures during construction;

Consultation and information disclosure will be held in the area of influence. In all occasions the date, time and venue of the consultation will be decided by the stakeholders keeping in view their prior engagement and availability. Group discussion with various groups in the project influence area will be conducted in the public places convenient to them while KIIs will be done by visiting the offices/place of the key informants.

8.3 Consultation and Participation

Consultation meetings will be held at/ near the WTP sites, areas along transmission lines & OHSRs. Possible project affected parties/ interested parties will be consulted through focus group discussions and officials from relevant authorities, local government will be consulted as key informants. During consultation with the people in groups or individually, they will be briefed about the project including potential benefits, potential positive and adverse impacts and mitigation measures as well. People will be asked to raise some issues related to the probable impacts on them considering other similar establishments in the country. They will also be asked to suggest/demand some mitigation measures for their livelihoods and sustainable development.

8.4 Outcome and Interpretation of Stakeholder Consultations (PIU)

From the consultation carried out in both cities, the people and stakeholders have outlined certain concerns and needs. The outcome of the consultations and outcomes/feedbacks/advises and concerns will be incorporated in ESIA and mitigation measures will be proposed in ESMP

Following is the summary of the city wise consultations held as part of the preparation of the ESMF. Objective of the stakeholders Consultations

- 1. lidentify different categories of stakeholders in the context of this project and the likely risks and impacts posed to them;
- 2. Understand the requirements for engagement for each category of stakeholder under the project, including their information and engagement needs
- 3. To obtain the views & opinions of the direct & indirect stakeholders for sustainable and effective water supply services
- 4. Exclusive consultations will be held during ESIA with vulnerable and disadvantaged groups/individuals and women to address their concerns and needs
- 5. To find out what will be the impact positive and negative if the implementation of project is done; before construction, during construction and after construction.
- 6. To find out environmental & social risks involved during the process
- 7. To find out the possible solutions from the stakeholders
- 8. stakeholders feedback will be obtained on how the GRM should be structured and their views will be considered to finalize the GRM structure.

Target Stakeholders

- 1. Locals whose livelihood is likely to be impacted
- 2. Day to day business, movement etc will be hampered along transmiison route
- 3. Fall in rate of land parcels due to development

- 4. Ward councillors, Mayor
- 5. NGOs/ Youth Employment Federation
- 6. Resident welfare Associations
- 7. Local Community
- 8. Local street vendors. Kiosk owners
- 9. Shopkeepers
- 10. Senior Citizens

8.5 Summary of Previous Stakeholder Engagement Activities

As part of preparation 2 separate rounds of Stakeholder consultations were undertaken by PMIDC. The first was social screening and consultations was done internally by the Smart City staff of the Amritsar and Ludhiana municipalities between August- October 2019, wherein the staff held consultations with the local community, took a transect walk along the potentially impacted areas to understand land requirements, presence of squatters, encroachers, get people's views on the proposed project, understand their views on any adverse social and environmental impacts and elicit necessary community participation in the program.⁵ The second round of community consultations were done in January- February 2020 as part of the ESMF and ESMP preparation process by the consultant agency hired for preparation of the safeguards instruments. These consultations aimed to obtain the views of direct & indirect stakeholders for sustainable and effective water supply services, find out the likely project impacts (positive and negative) during different stages of the project (before construction, during construction and after construction) and the associated environmental & social risks, as perceived by these stakeholders, and understand from them the possible measures required to minimize or manage those risks

Summary of Round -I Consultations (August- October 2019)

Consultations around the potential sites for OHSRs/ ESRs in the 2 cities brought out the following:

- 1. The participants who were also residents of the city appreciated the plan of the municipal corporation to switch from ground to surface water, in view of the rapid depletion of Ground water in the cities and the deterioration in water quality.
- 2. They suggested that proper measures be taken to reduce disturbance to the residents due to dust and noise during the construction phase.
- 3. Where OHSRs were proposed inside park premises, residents recommended common toilet facility for use by residents and outsiders, improved electricity and lighting in the park, proper plantations and improved greenery in the park and better infrastructure for children.
- 4. Stakeholders around the WTP side suggested that the access road to their village/ habitation be improved, since it will get damaged during WTP construction. They requested that proper drinking water facility be provided to the local villagers along with proper drainage systems and also wanted employment for local residents during the construction and operational phase of the project

⁵ These consultations covered one potential WTP and 17 OHSR sites apart from 6 additional consultation covering 50 stakeholders in Amritsar City and 12 OHSR/ UGSR sites in Ludhiana City covering 124 stakeholders.

Summary of Round –II Consultations (January- February 2020)

In Amritsar city consultations were held at 5 locations with 129 stakeholders, which included Ward councillors, Mayor, NGOs, Youth, Resident welfare Associations, Local Community, street vendors/ Shopkeepers and Senior Citizens. The following were the concerns and measures suggested by them:

Stakeholder Concerns	Suggested Measures
Proper height of the OHSR needs to be maintained so that flow of water at good pressure	Ensure proper Height of the OHSR considering the locality
is available to households	
Availability & timing of water supply needs to ensure the requirements of the residents	Availability of 24x 7 water supply in the area will be good
Measures need to be in place to ensure environmental safety and no tampering of the OHSR	Safety measures should be in place along with some, security at the OHSR sites
Maintenance of greenery around the OHSR will be good	Plantation of trees around the OHSR will be a good step in this direction
-	Suggestion on other locations, including government
in the locality which many people visit for walks and recreation	institutions available in the vicinity were made for OHSR
Debris from the vehicles used in the construction phase will cause dust pollution	Vehicles used for carrying the construction materials should be covered to minimize dust
Emergency and alternate back-up arrangements for the OHSRs	Provisions need to be in place like extra motors for emergency in case the main pumping mechanism at the OHSR fails
Existing pipelines are more than forty years old and in a poor condition, at some place the drinking water is getting contaminated with sewerage due to leakages	Instead of just augmentation and repair, totally new pipelines should be laid till the households for water supply

In Ludhiana city consultations were held at 8 locations with 77 stakeholders which included ward councillors, NGOs, youth, resident welfare associations, local community, street vendors/ Shopkeepers and Senior Citizens. The following were the concerns and measures suggested by them:

Stakeholder Concerns	Suggested Measures
There is interrupted water supply, Water	Repair old OHSRs is required before initiating construction of
supply pressure is low and current	new storage tanks; to maintain adequate water supply
schemes have unreliable water lifting	pressure, the corporation should ensure proper height of the
arrangements	OHSRs; Existing tubewell supply should not be disrupted so
	that it can work as a backup in case of failure of the new
	system; there should be proper arrangement for lifting water
	to the tanks including provision of extra motors in case of
	emergency.
Safety of OHSR needs to be addressed	There should be a boundary-wall around the OHSR for safety
	of reservoir & preventing unauthorized access
Environmental and safety measures need	There should be a plan available for fire safety at location
to be in place at the OHSRs	with high population density and areas with several micro-
	small enterprises as the risk of fire is very high in such areas

Greenery near the OHSR needs to be in	Plantation of trees around the OHSR needs to be done
place	
If 24x 7 water supply is plabbed then	Slogans regarding water conservation and saving water need
awareness about water conservation	to be written around the boundary walls of the OHSRs
needs to be done around the OHSR	
	Location of OHSRs should be checked and assessed before
after consultation with residents and	undertaking the construction of OHSRs
proper planning	
,	Maximum care needs to be taken to minimize disruption to
	the daily routine of the residents and establishments
construction	
-	Vehicles used for carrying construction materials should be
	covered and properly handled
managed well	
	Suggestions on identification of alternate sites instead of the
	ones chosen, which are more appropriate and that will have
	minimum adverse impact and cause least inconvenience to
	the local communities
	The old OHSRs should be demolished before initiating
	construction of new ones as they pose danger to residents
_	Approval for OHSR construction should be given only after
construction ownership of land needs to	
be ensured- whether the city	
improvement trust owns it or the	
corporation	
	OHSR body and pipelines should be made up of steel so that
should be in place so that pipelines are	
not damaged by tampering or digging for	
other civil works	
-	Pipelines should be reconstructed and roads repaired at the
6	earliest, immediately after the construction; park
-	beautification should be undertaken
	Convenience of residents of the area should be taken into
	consideration during the construction of OHSR & laying of
	pipelines.
	Works along main roads should be done during night hours,
	so that traffic disruption is minimal
	During OHSR construction, O&M of water supply services,
opportunities to local stakeholders	people from the locality should be provided employment

8.6 Grievance Redress Mechanism (GRM)

Efficient Grievance redress mechanism will be developed to assist the PAPs resolve their queries and complaints. Each RP will detail specific grievance redress mechanisms.

Grievances of PAPs will first be brought to the attention to the site office level of the PIU which shall be redressed within two weeks from the receipt of complaints. Grievances not redressed by the PIU staff (field level) will be brought to the Grievance Redress Committee (GRC) which shall be redressed within four weeks from the date of receiving the complaint at ESMU level. The GRC will have representatives

from PAPs, ESMU, field level staff, district magistrate/commissioner, local administration, revenue authority and local community.

The main responsibilities of the GRC will be to: (i) provide support to PAPs on problems arising from land/property acquisition; (ii) record AP grievances, categorize, and prioritize grievances and resolve them; (iii) immediately inform the PMU of serious cases; and (iv) report to PAPs on developments regarding their grievances and decisions of the GRC and the PMU. Other than disputes relating to ownership rights under the court of law, GRC will review grievances involving all resettlement benefits, compensation, relocation, replacement cost and other assistance.

The GRC will meet every month (if grievances are brought to the Committee), determine the merit of each grievance, and resolve grievances within a month of receiving the complaint. Records will be kept of all grievances received including contact details of complainant, date the complaint was received, nature of grievance, agreed corrective actions and the date these were affected, and final outcome. The GRCs will continue to function during the life of the Project including the defects liability period. For the PUGWSIP, the most likely complaints will be from the public as regards construction works, transmission line laying, burrowing, trenching, adjacent land parcel impacts, material transport, waste dumping, visual & environmental quality detoriation, social rights

Guiding Principles

The GRM for the PUGWSIP must be designed on the following universal principles:

- 1. <u>Accessibility and Social Inclusion</u>: The process has to be accessible to everybody that feels aggrieved and affected by the project regardless of age, gender, health condition or economic status in the communities. Vulnerable groups including women, aged, children and the physically challenged should have the same equal opportunities and access to present their complaints without complications as with other people.
- 2. <u>Simplicity</u>: the filing & registering of complaints and grievances will be kept simple and the process of redress will be easily understandable by all stakeholders and the public.
- 3. <u>**Transparency:**</u> The system will encourage both positive and negative feedbacks. These feedbacks will be made available to all stakeholders to ensure they are adequately informed on issues that might hinder or enhance the sustenance of the project. The GRM will view and analyse all issues with transparent objectivity.
- 4. <u>Anonymity of grevient: all details of grevient will not be disclosed or made public, etc.</u>
- 5. **Inclusivity:** It is important that representatives of the community and stakeholders are involved in the GRM and everybody kept informed on any progress made in them.
- 6. **Due Process and Impartiality:** Every grievant will have the right to be present and be heard before a duly constituted body saddled with the responsibility of hearing and managing their grievances. The mechanism will be independent so that it will be perceived as fair by all.
- 7. <u>Quick Action:</u> Response to grievance and feedbacks will be prompt and direct to the grievant or the feedback provider. Grievances will be acknowledged at the point of uptake and the ensuing decisions will be communicated within 48 hours of reaching them.
- 8. <u>Qualification:</u> Personnel that would be involved in grievance redress should have basic communications skills as well as mediation, reconciliation and negotiation training. <u>Grievance</u> <u>Uptake Points:</u> There will be specified grievance uptake points where grievances/complaints will be lodged. The time frame for a response will be known to the grievant. Investigation and deliberations on the complaint will be publicly disclosed and communicated promptly.

9. <u>Analysis:</u> In grievance redress it is important for handlers to be clear on all the issues. The first step is an honest appraisal of whether the feedback is proactive or reactive. Facts have to be established against the interest and goal of grievant. Fact-finding is essential for meaningful and sustainable grievance/conflict redress. The handlers of grievance redress also need to appraise the complaints against relevance to the project and the project policies. Grievance handlers also need to know the category of grievance involved and treat accordingly. Grievances need to be characterized both for the sake of proper redress and for evaluation purpose.

Grievance Procedure

As the GRM works within existing legal and cultural frameworks, it is recognized that the GRM will comprise project level and Punjab judiciary level redress mechanisms. Most pproject related grievances could be minor and site-specific. Most grievances are to be received directly on-site by the designated site representative of PMIDC that will attempt to resolve them satisfactorily on-site. The designated site representative will inform the PIU of these complaints and their outcomes, and of others not satisfactorily resolved so that they could be escalated. All offline complaints will need to be logged in the site Complaints Register and periodically compiled at the city level for analysis and reporting purposes.

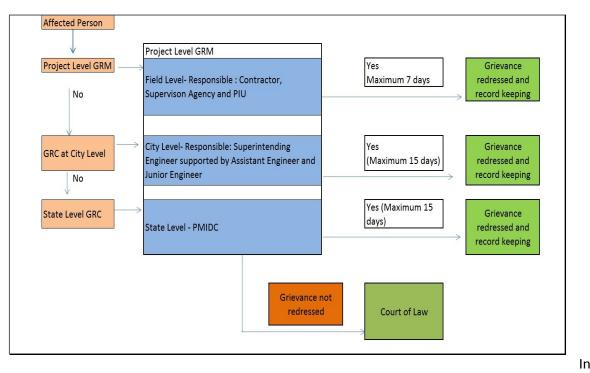
On receipt of each complaint, the representative will note the date, time, name and contact details of the complainant, and the nature of the complaint in the Complaints Register and will inform the complainant about the timeframe within which to expect a response/ redress. In case the representative is not able to redress the grievance within the project specified timeframe, it will be his/ her responsibility to escalate it to the PIU at the municipal corporation. Should the PIU be unable to resolve the complaint to the satisfaction of the aggrieved persons, it will then refer the complaint directly to the PMU at PMIDC.

Steps:

- 1. <u>**Registration:**</u> This should be the first step and will involve the social contact person/institution receiving the complaint from the complainant. The complainant is expected to fill out and return a "complainant form" to the social Contact person/institution who in turn will acknowledge receipt of the complaint within 2 business working days.
- 2. <u>Verification:</u> The verification will determine among other things whether the matter has any relationship with the Project and whether the level at which it is presented can handle it. This will mean a quick referral of the case either to the next level or the traditional rulers or to law enforcement. Part of investigation will also be assessing the cost of loss or risk involved in the grievance.
- 3. **Processing:** The processing step is when options for the approach to resolving the case are weighed and determined. Parties involved in the case are brought together for a first attempt at resolution with suggestion from the parties by the social contact personnel. The social personnel at a certain level then decide where the case should go to for hearing and resolution if complainant decides to pursue the matter further. This should happen within five days from investigation.
- 4. **Implementation and case closing:** The social contact personnel then refer the case to the responding authority within the level for GRM implementation. This authority may be the chairman of the GRC or the officers with direct responsibility over the nature of the case

within the PMU. Putting this in writing makes the appeal process faster in case of dissatisfaction on the part of the complainant. And in the case of satisfaction, it is an instrument to compel execution of decision. The outcome of the Grievance Redress process is therefore communicated to the complainant and other concerned party. The result of the process can vary. The request of the complainant may be turned down, compensation may be recommended, or Management may simply apologize to the grievant.





addition to this GRM, communities and individuals who believe that they are adversely affected by the WB supported project may submit complaints to the WB's Grievance Redress Service (GRS). The GRS ensures that complaints received are promptly reviewed in order to address project-related concerns. Project affected communities and individuals may submit their complaint to the WB's independent Inspection Panel which determines whether harm occurred, or could occur, as a result of WB non-compliance with its policies and procedures. Complaints may be submitted at any time after concerns have been brought directly to the World Bank's attention, and Bank Management has been given an opportunity to respond.

ANNEX ANNEX 1: Sample Environmental and Social Screening Form

Project Name Project Details in Brief:

Project location/s:

	Project Details				
Sl.no	Components	Details			
1	Project components				
2	Details of Alignment / Components (main components				
	including construction activities)				
3	Location of the Project Sites &				
	Current Land use (Provide information for all sites				
	involved in the project), any historic land use (related				
	to heritage, or contamination)				
	Site Survey No:/s (with ownership), Geographical co-				
	ordinates of the site				

Proposed Resource Use

	Resource Use					
Sl.no	Proposed Resources	Area/	Unit	Details		
		Quantity				
(i).	Land Area proposed to be used: Location wise					
	(in sq km / sq m)					
(ii).	Estimated energy consumption for the					
	project activities – Source wise					
(iii).	Estimated usage of water quantity for the					
	project: Ground Water and Surface water?					

Baseline Environmental Conditions

Sl.no	Environmental Aspects	Yes	No	Details
1	Is the project site located on or adjacent to			
	any of the following (Provide information for			
	all sites and alignment of the project			
	components/subcomponents, associated			
	activities; mention distance to these			
	features in meters/kilometres)			
i)	Critically Vulnerable Coastal Areas, Eco-			
	sensitive Areas			
ii)	Cultural Heritage site, Protected			
	monuments			
iii)	Natural Forests / Protected Areas			
	Is the project in an eco- sensitive or			
	adjoining an eco-sensitive area?			
	If Yes, provide details.			
iv)	Any other Wetlands/ Mangrove/ Estuarine			
	Region?			
v)	Any Natural Habitat areas, areas with			

Sl.no	Environmental Aspects	Yes	No	Details
	natural features?			
vi)	Any other Sensitive Environmental			
	Components?			
vii)	Any Residences, schools, hospitals, sensitive receptors?			
viii)	Any culturally – socially important paths, areas/religious occupancies, burial grounds, tourist or pilgrim congregation areas, borders, etc?			
ix)	Any Drinking water source, upstream and downstream uses of rivers, etc?			
x)	Any Low-lying areas prone to flooding/areas of Tidal Influence?			
xi)	Any areas affected by other disasters?			
2	Is the site in Critical / Over Exploited condition?			
3	Is the area disaster-prone? If yes; list all disaster zone categories applicable			
4	Describe the soil and vegetation on site	n/a	n/a	
5	Is the site area and condition suitable for proposed development?			
6	Describe existing pollution or degradation in the site(s)	n/a	n/a	
7	Any other remark on baseline condition?			

Anticipated Environmental Impacts: Impacts on Land, Geology and Soils

Sl.no	Impacts	Yes/	No	Details
		May create		
8.	Will the proposed project cause the followi	ng on Land / S	ioil?	
i)	Impact on Surrounding Environmental			
	Conditions including Occupation on Low			
	lying lands/flood plains			
ii)	Substantial removal of Top Soil (mention			
	area in sqm)			
iii)	Any degradation of land / eco-systems			
	expected due to the project?			
iv)	Loss or impacts on Cultural/heritage			
	properties			
V)	Does the project activity involve cutting			
	and filling/ blasting etc?			
vi)	Will the project cause physical changes in			
	the project area (e.g., changes to the			
	topography) due to earth filling,			
	excavation, earthwork or any other			
	activity?			

Sl.no		,	No	Details
		May create		
vii)	Will the project involve any quarrying/			
	mining etc?			
viii	Will the project / any of its component			
	contaminate or pollute the Land?			

Impacts on Water Environment

Sl.no	Impacts	Yes/ May Create	No	Details
9	Will the subproject or its components caus (Quantity or Quality):	e any of the foll	owing im	pact on Water sources
i)	Details of Surface water quality at intake point – contaminations			
ii)	Will the activities have proposed at the site(s) impact water quality (surface or underground) and water resource availability and use? Will this sub-project involve the dredging of water bodies, sea, canals, etc.			
iii)	Impacts on Water Resources			
iv)	Pollution of Water bodies/ground water nearby or downstream			
v)	Will the project affect the River /cannel flow pattern, stream pattern or any other irrigation canal?			
vi)	Will the project result in stagnation of water flow or pondage or weed growth			

Impacts on Biodiversity and Host Communities

Sl.no	Environmental Impacts	Yes/ May	No	Details		
		Create				
10	Will the subproject or its components cause any of the following impacts on Biodiversity or					
	the neighborhood					
i)	Will the project necessitates cutting of?					
	Trees / Loss of Vegetation					
ii)	Will the project result in Health & Safety					
	Risks in the neighborhood including the					
	release of toxic gases, accident risks					
iii)	Potential risk of habitat fragmentation					
	due to the clearing activities? (e.g.					
	Hindrance to the local biodiversity like					
	disturbing the migratory path of animals/					
	birds etc.)					
iv)	Potential Noise and Light Pollution or					
	disturbance to surrounding					
	habitats/communities					

Sl.no	Environmental Impacts	Yes/ May Create	No	Details
v)	Potential disruption to common property, accessibility, traffic disruptions, conflicts or disruption to the local community within the subproject area?			

Impacts due to Storage and Wastes: Pollution and Hazards

	Туре	Yes	Νο	Details
11	Will the subproject or its components cause wastes or pollution due to releases during va			orage of materials,
i)	Will the project use or store dangerous substances (e.g., large quantities of hazardous chemicals/ materials like Chlorine, Diesel, Petroleum products; any other?			
ii)	Will the project produce solid or liquid wastes; including construction/demolition wastes (including dredging, de-weeding wastes, muck/silt, dust); polluted liquids?			
iii)	Will the project cause or increase air pollution or odour nuisance?			
iv)	Will the project generate or increase noise levels which will impact surrounding biodiversity or communities?			
v)	Will the project generate or increase visual blight or light pollution?			
vi)	Will the project cause water pollution? (of waterbodies/ groundwater)?			
vii)	Will the project involve dangerous construction activities which may be a safety concern to workers/ host communities			
viii	Is there a potential for release of toxic gases or accident risks (e.g. potential fire outbreaks)			
12	Describe any other features of the project that could influence the ambient environment			

Suggested Environmental Enhancement Measures

	Enhancement Measures	Yes	No	Details
14	Has the subproject design considered the following enhancement measures?			
i)	Energy conservation measures/ energy recovery options incorporated in subproject design			

ii)	Considered waste minimization or waste reuse/recycle options		
iii)	Rainwater harvesting, water recycling and other water resource enhancement measures		
iv)	Considerations for extreme events, drought, flood, other natural disasters		
vi)	NOC for water withdrawal from surface water source		
vii)	Mining Permit (for dredging)		
viii)	NOC for transportation and storage of diesel, oil and lubricants, etc.		
ix)	Others (Mention)		

Land U	and Use, Resettlement, and/or Land Acquisition				
Sl.no	Components	Yes	No	Details	
1	Does the project involve acquisition of				
	private land?				
2	Alienation of any type of Government land				
	including that owned by Urban Local Body?				
3	Clearance of encroachment from				
	Government/ Local body Land?				
4	Clearance of squatters/hawkers from				
	Government/ Local Body Land?				
5	Number of structures, both authorized and/				
	or unauthorized to be acquired/ cleared/				
6	Number of households to be displaced?				
7	Village common properties to be alienated				
	Pasture Land (acres) Acquisition / burial				
	ground and others specify?				
8	Existing land uses on and around the project				
	area (e.g., community facilities, agriculture,				
	tourism, private property) will be affected?				
9	Will the project result in construction				
	workers or other people moving into or				
	having access to the area (for a long-time				
	period and in large numbers compared to				
	permanent residents)?				
10	Are financial compensation measures				

and Us	e, Resettlement, and/or Land Acquisition			
Sl.no	Components	Yes	No	Details
	expected to be needed?			
	Crops, Fruit Trees, Household Infrastructure	and liv	velihood	<u> </u>
	Will the project result in the permanent or			
	temporary loss of the following?			
	Crops?			
	Fruit trees? Specify with numbers			
11.3	Petty Shops			
11.4	Vegetable/Fish/Meat vending			
11.5	Cycle repair shop			
11.6	Garage			
11.7	Tea stalls			
11.8	Grazing			
11.9	Loss of access to forest produce			
11.10	Any others - specify			
Welfar	re, Employment, and Gender			
12	Is the project likely to provide local employment opportunities, including employment opportunities for women?			
13	Is the project being planned with sufficient attention to local poverty alleviation objectives?			
14	Is the project being designed with sufficient local participation (including the participation of women) in the planning, design, and implementation process?			
Histori	ical, Archaeological, or Cultural Heritage Site	:S	I	
15	Historical heritage site(s) require excavation near the same?			
16	Archaeological heritage site(s) require excavation near the same?			
17	Cultural heritage site(s) require excavation near the same?			
18	Graves or sacred locations require excavations near the same?			
Tribal	Population/Indigenous People	1		

Land U	and Use, Resettlement, and/or Land Acquisition				
Sl.no	Components	Yes	No	Details	
19	Does this project involve acquisition of any land belonging to Tribal people?				
Benef	iciaries		_	1	
20	Population proposed to be benefitted by the proposed project	Appro	x. no.:		
21	No. of Females proposed to be benefitted by the proposed project	Appro	x. no.:		
22	Vulnerable households /population to be benefitted	Appro	x. no.:		
23	No. of Families to be benefitted	Appro	x. no.:		

Project Categorization and Need for Environmental and Social Instruments, Oversight

Project Category	🗆 Low 🗆 Moderate 🗆 Substantial 🗆 High
Key Reasons	
Environmental and Social Instruments	Detailed ESIA and ESMP
Required	🗆 ESA
	🗆 RAP
	Site-specific ESMP

Status	Agency / Official	Name, Signature with Date and Seal
Prepared by	Environmental Specialist	
	Environmental Expert in charge	

Checked and Categorized as (low, moderate,	PMU	
substantial, high) by	Environmental Specialist	

Reviewed & accepted by	PMU	
	Environmental Specialist	

This Screening sheet must be completed for each of the proposed subproject and forwarded to the Environment and Social Specialist and in Respective PMU along with the following enclosures. **Enclosures:**

- 1. Provide maps with the geographical location of the project;
- 2. an appropriately scaled map clearly showing the project area and project sites with land use, existing buildings, infrastructure, vegetation, adjacent land use, utility lines, access roads and any planned construction, and
- 3. any other information to describe the project, locations and possible impact as required.
- 4. Land details for the project sites, location, survey numbers,
- 5. extent available and required, land use classification, current use of the site,
- 6. land ownership, alienation/acquisition status, as required along with a certificate giving availability of sites required for the project by the borrower

Project Categorization and Need for Standards Instruments, Oversight

Project Category	🗆 Low 🗆 Moderate 🗆 Substantial 🗆 High
Key Reasons	
Environmental and Social Instruments	Detailed ESIA and ESMP
Required	🗆 ESA
	🗆 RAP
	Gite-specific ESMP

Status	Agency / Official	Name, Signature with Date and Seal
Prepared by	Social Specialist	
	Social Expert / in – charge	
Checked and Categorized as (low, moderate,	PMU	
substantial, high) by	Social Specialist	

Reviewed & accepted by	NPMU	
	Social Specialist	

ANNEX 2: Generic EIA Terms of Reference

Introduction and context

This part will be completed in time and will include necessary information related to the context and methodology to carry out the study.

Objectives of study

This section will indicate (i) the objectives and the project activities; (ii) the activities that may cause environmental and social negative impacts and needing adequate mitigation measures

Tasks

To take the following into account:

- 1. Assess the potential environmental and social impacts related to project activities and recommend adequate mitigation measures, including costs estimation.
- 2. Review institutional assessment and framework for environmental management.
- 3. Identify responsibilities and actors for the implementation of proposed mitigation measures
- 4. Assess the capacity available to implement the proposed mitigation measures and suggest recommendation in terms of training and capacity building and estimate their costs.
- 5. Develop an Environmental and Social Management Plan (ESMP) for the project. The ESMP should underline
 - the potential environmental and social impacts resulting from project activities
 - the proposed mitigation measures;
 - the institutional responsibilities for implementation;
 - the monitoring indicators;
 - the institutional responsibilities for monitoring and implementation of mitigation measures;
 - The costs of activities; and
 - the calendar of implementation.
- 6. Public consultations. The ESMP results and the proposed mitigation measures will be discussed with relevant stakeholders, NGOs, local administration and other organizations mainly involved by the project activities. Recommendations from this public consultation will be include in the final ESMP report.

Outline of the ESIA & ESMP report

The report should include the following items (not necessarily in the order shown):

- 1. Cover page
- 2. Table of contents
- 3. List of acronyms
- 4. Executive summary. Concisely discusses significant findings and recommended actions.

- 5. Policy, legal, and administrative framework. Discusses the policy, legal, and administrative framework within which the ESIA is carried out. Identifies relevant international environmental agreements to which the country is a party.
- 6. Project description. Concisely describes the proposed project and its geographic, ecological, social, and temporal context. Normally includes a map showing the project site and the project's area of influence. Each ESIA study for the WTPs should specify requirements to test intake water quality, with recommendations for specifications of the WTP to align with the outcomes
- 7. Baseline data. Assesses the dimensions of the study area and describes relevant physical, biological, and socioeconomic conditions, including any changes anticipated before the project commences. Also takes into account current and proposed development activities within the project area but not directly connected to the project. Data should be relevant to decisions about project location, design, operation, or mitigation measures. The section indicates the accuracy, reliability, and sources of the data.
- 8. Environmental & Social impacts. Predicts and assesses the project's likely positive and negative impacts, in quantitative terms to the extent possible. Identifies mitigation measures and any residual negative impacts that cannot be mitigated. Explores opportunities for environmental & social enhancement. Identifies and estimates the extent and quality of available data, key data gaps, and uncertainties associated with predictions, and specifies topics that do not require further attention.
- 9. Analysis of alternatives. Systematically compares feasible alternatives to the proposed project site, technology, design, and operation--including the "without project" situation--in terms of their potential environmental impacts; the feasibility of mitigating these impacts; their capital and recurrent costs; their suitability under local conditions; and their institutional, training, and monitoring requirements. For each of the alternatives, quantifies the environmental impacts to the extent possible. States the basis for selecting the particular project site and justifies recommended emission levels and approaches to pollution prevention and abatement.
- 10. Environmental & Social management plan (ESMP). Covers mitigation measures, monitoring, and institutional strengthening. A project's (ESMP) consists of the set of mitigation, monitoring, and institutional measures to be taken during implementation and operation to eliminate adverse environmental and social impact, offset them, or reduce them to acceptable levels. The plan also includes the actions needed to implement these measures. To prepare a management plan, the borrower and its ESIA team (a) identify the set of responses to potentially adverse impact; (b) determine requirements for ensuring that those responses are made effectively and in a timely manner; and (c) describe the means for meeting those requirements. More specifically, the EMP includes the following components.
 - Mitigation
 - The EMP identifies feasible cost-effective measures that may reduce potentially significant adverse environmental impact to acceptable levels. The plan includes compensatory measures if mitigation measures are not feasible, costeffective, or sufficient. Specifically, the ESMP:
 - identifies and summarizes all anticipated significant adverse environmental impacts (including those involving land acquisition, involuntary resettlement, labour management, etc);
 - Provides linkage with any other mitigation plans (e.g., for involuntary resettlement, indigenous peoples, cultural property or other social impacts such

as potential issues of violence against women and children resulting from influx of workers in communities in the subproject area etc.) required for the project.

• Monitoring

Environmental monitoring during project implementation provides information about key environmental aspects of the project, particularly its environmental impact, and the effectiveness of mitigation measures. Such information enables the borrower and the Bank to evaluate the success of mitigation as part of project supervision, and allows corrective action to be taken when needed. Therefore, the ESMP identifies monitoring objectives and specifies the type of monitoring, with linkages to the impact assessed in the ESIA report and the mitigation measures described in the ESMP. Specifically, the monitoring section of the EMP provides (a) a specific description, and technical details, of monitoring measures, including the parameters to be measured, methods to be used, sampling locations, frequency of measurements, detection limits (where appropriate), and definition of thresholds/indicator that will signal the need for corrective actions; and

(b) monitoring and reporting procedures to

(i) ensure early detection of conditions that necessitate particular mitigation measures, and

(ii) furnish information on the progress and results of mitigation.

• Capacity Development and Training

To support timely and effective implementation of environmental project components and mitigation measures, the ESMP draws on the ESIA's assessment of the existence, role, and capability of environmental units on site or at the regency, provincial or central level. If necessary, the ESMP recommends the establishment or expansion of such units, and the training of staff, to allow implementation of ESIA recommendations. Specifically, the ESMP provides a specific description of institutional arrangements - who is responsible for carrying out the mitigation and monitoring measures (e.g., for operation, supervision, enforcement, monitoring of implementation, remedial action, financing, reporting, and staff training). To strengthen environmental management capability in the agencies responsible for implementation, most ESMPs cover one or more of the following additional topics: (a) technical assistance programs, (b) procurement of equipment and supplies, and (c) organizational changes.

• Implementation Schedule and Cost Estimates

For all three aspects (mitigation, monitoring, and capacity development), the ESMP provides (a) an implementation schedule for measures that must be carried out as part of the project, showing phasing and coordination with overall project implementation plans; and (b) the capital and recurrent cost estimates and sources of funds for implementing the ESMP. These figures are also integrated into the total project cost tables.

- 11. Stakeholder Engagement
- 12. ESCP
- 13. Conclusion and Recommendations
- 14. Annexes:
 - I. List of persons / institutions meet
 - II. Technical drawings, plans & maps

- III. Resettlement Action Plan
- IV. Stakeholders Engagement Plan and Grievance Redressal
- V. Consultations details -MoM, signatures, photographs
- VI. Labour Management Procedure
- VII. Detailed Primary baseline data for Physicochemical, Social & Biodiversity
- VIII. Traffic management plan

ANNEX 3: Generic Waste Management Plan (WMP)

This waste management plan is to address waste that could be generated during the civil works and other activities likely to be generated during the implementation, operation and maintenance phase of this PUGWSIP. It entails appropriate, cost effective and environment-friendly options for reduction, collection, handling, treatment and safe disposal of the waste streams in line with best practices.

Objective of Waste Management Plan

The objectives of this WMP are:

- 1. To assess the current waste management situation;
- 2. To assess local handling, treatment and disposal options;
- 3. Capacity- building Requirements for Staff;
- 4. Waste Categorization Stream (types of waste);
- 5. Waste Collection and Treatment; and
- 6. Implementation Timetable

The Table below shows the summary of a generic Waste Plan

PROJECT PHASE	DESCRIPTION	WASTE TREATMENT	RESPONSIBILIT Y	COST (\$)
CONSTRUCTION (WTP & OHSR)	residues and chippings and, metals, glass,	 Waste must be stored temporarily in designated areas daily Waste should be evacuated weekly 	Contractor	
	electrical & plumbing fixtures, debris, gravel, sand, cardboard Waste generated	 4. On site waste collection and storage points should be located in areas that can easily be accessed by waste collection trucks without hindrance to traffic on the main road. 4. A management should be put in place and should be prepared in accordance with the 1. National Solid & 		
OPERATION AND MAINTENANCE	in this phase will typically be Solid, hazardous effluen water from WTP plant.	Hazardous Management regulation & Guideline	O&M Contractor/ MC	
			TOTAL	

ANNEX 4: Applicable Environment Standards of Gol

The Central Pollution Control Board (CPCB) has stipulated different environmental standards with regards to. Ambient Air Quality, Noise Quality, Water and Wastewater for the country as a whole under EP Act, 1986. WB EHS guidelines shall also be applicable for best international practices. Some of these standards shall be only be applicable either construction phase or operation phase of the proposed plant. The applicable environmental standards for the proposed project have been discussed in the subsequent sections. The ambient air quality standards will be applicable only during the construction phase of the project and the wastewater discharges from the project during both construction and operation phases shall be as per the general discharge standards as sector specific standards are not available for water supply projects.

Ambient Air Quality Standards

Standards for Ambient Air Quality will only be applicable during construction phase only as no air major polluting process is expected during operation phase of the project. National Ambient Air Quality Standards (NAAQS), as notified under Environment (Protection) Rules 1986 and revised through Environment (Protection) Seventh Amendment Rules, 2009 are given in Table below.

Pollutant	Time Weighted Average	Concentration in Ambient Air		
		Industrial, Residential, Rural and Other Areas	Ecologically Sensitive Area (notified by Central Government)	
Sulphur Dioxide (SO ₂),	Annual*	50	20	
μg/m ³	24 hours**	80	80	
Nitrogen Dioxide (NO₂),	Annual*	40	30	
μg/m³	24 hours**	80	80	
Particulate Matter (size less than 10 μm) or PM ₁₀ μg/m ³	Annual*	60	60	
	24 hours**	100	100	
Particulate Matter (size less than 2.5 μm) or PM _{2.5} μg/m ³	Annual*	40	40	
	24 hours**	60	60	
Ozone (O₃) μg/m³	8 hours*	100	100	
	1 hour**	180	180	
Lead (Pb)	Annual*	0.50	0.50	
μg/m³	24 hours**	1.0	1.0	
Carbon Monoxide (CO) mg/m ³	8 hours*	02	02	
	1 hour**	04	04	
Ammonia (NH₃) μg/m³	Annual*	100	100	
	24 hours**	400	400	
Benzene (C ₆ H ₆) μg/m ³	Annual*	5	5	
Benzo(a)Pyrene (BaP)- particulate	Annual*	1	1	

National Ambient Air Quality Standards

Pollutant	Time Weighted Average	Concentration in Ambient Air		
		Industrial, Residential, Rural and Other Areas	Ecologically Sensitive Area (notified by Central Government)	
phase only, ng/m³				
Arsenic(As), ng/m ³	Annual*	6	60	
Nickel (Ni), ng/m³	Annual*	20	20	

* Annual arithmetic mean of minimum 104 measurements in a year at a particular site taken twice a week 24 hourly at uniform intervals.

** 24 hourly or 8 hourly or 1 hourly monitored values, as applicable, shall be complied with 98% of the time, they may exceed the limits but not on two consecutive days of monitoring.

Source: National Ambient Air Quality Standards, Central Pollution Control Board Notification in the Gazette of India, Extraordinary, New Delhi, 18th November, 2009

Water Quality Standards

The designated best use classification as prescribed by CPCB for surface water is as given in Table below.

Designated Best Use	Class	Criteria
Drinking Water Source without conventional treatment but after disinfection	A	 Total Coliforms Organism MPN/100ml shall be 50 or less pH between 6.5 and 8.5 Dissolved Oxygen 6mg/l or more Biochemical Oxygen Demand 5 days 20 °C, 2mg/l or less
Outdoor bathing (Organised)	В	 Total Coliforms Organism MPN/100ml shall be 500 or less pH between 6.5 and 8.5 Dissolved Oxygen 5mg/l or more Biochemical Oxygen Demand 5 days 20 °C, 3mg/l or less
Drinking water source after conventional treatment and disinfection	С	 Total Coliforms Organism MPN/100ml shall be 5000 or less pH between 6 and 9 Dissolved Oxygen 4mg/l or more Biochemical Oxygen Demand 5 days 20 °C, 3mg/l or less
Propagation of Wild life and Fisheries	D	 pH between 6.5 and 8.5 Dissolved Oxygen 4mg/l or more Free Ammonia (as N) Biochemical Oxygen Demand 5 days 20 °C, 2mg/l or less
Irrigation, Industrial Cooling, Controlled Waste disposal	E	 pH between 6.0 and 8.5 Electrical Conductivity at 25 °C micro mhos/cm, maximum 2250 Sodium absorption Ratio Max. 26 Boron Max. 2mg/l
	Below-E	Not meeting any of the A, B, C, D & E criteria

Primary Water Quality Criteria for Designated-Best-Use-Classes

Characteristics	Desirable limit	Permissible limit		
Essential Characteristics				
Colour, Hazen Units, Max	5	25		
Odour	Unobjectionabl	-		
	е			
Taste	Agreeable	-		
Turbidity, NTU, Max	5	10		
PH value	6.5 to 8.5	-		

Characteristics	Desirable limit	Permissible limit
Total Hardness (as CaCo3), mg/l, Max	300	600
Iron (as Fe), mg/l, Max	0.3	1.0
Chlorides (as Cl), mg/l, Max	250	1,000
Residual free chlorine, mg/l, Max	0.2	-
Desirable (Characteristics	
Dissolved solids, mg/l, Max	500	2,000
Calcium as (Ca), mg/l, Max	75	200
Magnesium (as Mg), mg/l, Max	30	75
Copper (as Cu), mg/l, Max	0.05	1.5
Manganese (as Mn), mg/l, Max	0.1	0.3
Sulphate (as So₄), mg/l, Max	200	400
Nitrate (as No₃), mg/l, Max	45	100
Flouride (as F0, mg/l, Max	1.0	1.5
Phenolic compounds (as C_6H_5OH), mg/l,	0.001	0.002
Max		
Mercury (as Hg), mg/l, Max	0.001	-
Cadmium (as Cd), mg/l, Max	0.01	-
Selenium (as Se), mg/l, Max	0.01	-
Arsenic (as As), mg/l, Max	0.05	-
Cyanide (as CN), mg/l, Max	0.05	
Lead (as Pb), mg/l, Max	0.05	-
Anionic detergents (as MBAS), mg/l, Max	0.02	1.0
Chromium (as Cr ⁶⁺), mg/l, Max	0.05	-
PAH, mg/l, Max	-	-
Mineral oil, mg/l, Max	0.01	0.03
Pesticides, mg/l, MAX	Absent	0.001
Alkalinity, mg/l, Max	200	600
Aluminum (as Al), mg/l, Max	0.03	0.2
Boron, mg/l, Max	1	5

Irrigation water quality: Guidelines are available to evaluate quality of water for irrigation. For irrigation, water can be classified in five classes depending upon its chemical properties.

	Guidelines for Evaluation of impation water Quarty				
Water class	Sodium (Na) %	Electrical	SAR	RSCmeq/l	
	conductivity (mS/cm)				
Excellent	< 20	< 250	< 10	< 1.25	
Good	20 - 40	250 - 750	10 - 18	1.25 - 2.0	
Medium	40 - 60	750 - 2,250	18 - 26	2.0 - 2.5	
Bad	60 - 80	2,250 - 4,000	> 26	2.5 - 3.0	

Guidelines for Evaluation of Irrigation Water Quality

Very bad	> 80	> 4,000	> 26	> 3.0
----------	------	---------	------	-------

Ambient Noise Standards

Noise standards notified by the MoEF&CC vide gazette notification dated 14 February 2000 based is given in table below

Ambient All Quality standards in respect of Noise					
Area Code	Category of Area/Zone	Limits in dB(A) Leq*			
		Day Time Night Time			
(A)	Industrial area	75 70			
(B)	Commercial area	65 55			
(C)	Residential area	55 45			
(D)	Silence Zone	50 40			

Ambient Air Quality standards in respect of Noise

Note: -

- 1. Day time shall mean from 6.00 a.m. to 10.00 p.m.
- 2. Night-time shall mean from 10.00 p.m. to 6.00 a.m.
- 3. Silence zone is defined as an area comprising not less than 100 meters around hospitals, educational institutions and courts. The silence zones are zones, which are declared as such by the competent authority.
- 4. Mixed categories of areas may be declared as one of the four-abovementioned categories by the competent authority.
 - 1. *dB (A) Leq denotes the time weighted average of the level of sound in decibels on scale A which is relatable to human hearing.
 - 2. A "decibel" is a unit in which noise is measured.
 - 3. "A" in dB (A) Leq, denotes the frequency weighting in the measurement of noise and corresponds to frequency response characteristics of the human ear.

ANNEX 5: Labour Management Procedure

The PUGWSIP project will cause an influx of local and external labour at the project sites. There would be worker camps established in the project sites. The impacts from these would increase opportunities for employment for the local people which is a positive move but on the negative side the requirement of resources, accumulation of waste both liquid and solid, potential spread of diseases and infections in the area, etc. needs to be managed. Waste disposal should be properly organized so that there would not be any littering and pollution of nearby river. All the construction sites, stores of materials, parking areas, temporary and permanent building, cleanliness of camps, ventilation, etc. should be carefully maintained. All the disposals should be properly supervised.

Overview of labor use on the project

This section describes the following, based on available information:

Number of Project Workers: The total number of workers to be employed on the project, and the different types of workers: direct workers, contracted workers and community workers. Where numbers are not yet firm, an estimate should be provided.

Characteristics of Project Workers: To the extent possible, a broad description and an indication of the likely characteristics of the project workers e.g. local workers, national or international migrants, female workers, workers between the minimum age and 18.

Timing of Labor Requirements: The timing and sequencing of labor requirements in terms of numbers, locations, types of jobs and skills required.

Contracted Workers: The anticipated or known contracting structure for the project, with numbers and types of contractors/subcontractors and the likely number of project workers to be employed or engaged by each contractor/subcontractor. If it is likely that project workers will be engaged through brokers, intermediaries or agents, this should be noted together with an estimate how many workers are expected to be recruited in this way.

Migrant Workers: If it is likely that migrant workers (either domestic or international) are expected to work on the project, this should be noted, and details provided.

Assessment of key potential labor risks

This section describes the following, based on available information:

Project activities: The type and location of the project, and the different activities the project workers will carry out.

Key Labor Risks: The key labor risks which may be associated with the project (see, for example, those identified in ESS2 and the GN). These could include, for example:

- 1. The conduct of hazardous work, such as working at heights or in confined spaces, use of heavy machinery, or use of hazardous materials
- 2. Likely incidents of child labor or forced labor, with reference to the sector or locality
- 3. Likely presence of migrants or seasonal workers
- 4. Risks of labor influx or gender-based violence
- 5. Possible accidents or emergencies, with reference to the sector or locality

Brief overview of labor legislation: terms and conditions

This section sets out the key aspects of national labor legislation with regards to term and conditions of work, and how national legislation applies to different categories of workers identified. The overview focuses on legislation which relates to the items set out in ESS2, paragraph 11 (i.e. wages, deductions and benefits).

Brief overview of labor legislation: occupational health and safety

This section sets out the key aspects of the national labor legislation with regards to occupational health and safety, and how national legislation applies to the different categories of workers identified. The overview focuses on legislation which relates to the items set out in ESS2, paragraphs 24 to 30.

Responsible staff

This section identifies the functions and/or individuals within the project responsible for (as relevant):

- 1. engagement and management of project workers
- 2. engagement and management of contractors/subcontractors
- 3. occupational health and safety (OHS)
- 4. training of workers
- 5. addressing worker grievances

In some cases, this section will identify functions and/or individuals from contractors or subcontractors, particularly in projects where project workers are employed by third parties.

Policies and procedures

This section sets out information on OHS, reporting and monitoring and other general project policies. Where relevant, it identifies applicable national legislation.

Where significant safety risks have been identified, this section outlines how these will be addressed. Where the risk of forced labor has been identified, this section outlines how these will be addressed (see ESS2, paragraph 20 and related GNs). Where risks of child labor have been identified, these are addressed. Where the Borrower has stand-alone policies or procedures, these can be referenced or annexed to the LMP, together with any other supporting documentation.

Age of employment

This section sets out details regarding:

- 1. The minimum age for employment on the project
- 2. The process that will be followed to verify the age of project workers
- 3. The procedure that will be followed if underage workers are found working on the project
- 4. The procedure for conducting risk assessments for workers aged between the minimum age and 18

Terms and conditions

This section sets out details regarding:

- 1. Specific wages, hours and other provisions that apply to the project
- 2. Maximum number of hours that can be worked on the project
- 3. Any collective agreements that apply to the project. When relevant, provide a list of agreements and describe key features and provisions
- 4. Other specific terms and conditions

Grievance mechanism

This section sets out details of the grievance mechanism that will be provided for direct and contracted workers and describes the way in which these workers will be made aware of the mechanism. Where community workers are engaged in the project, details of the grievance mechanism for these workers is set out .

Contractor management

This section sets out details regarding:

- 1. The selection process for contractors, as discussed in ESS2, paragraph 31 and GN 31.1.
- 2. The contractual provisions that will put in place relating to contractors for the management of labor issues, including occupational health and safety, as discussed in ESS2, paragraph 32 and GN 32.1
- 3. The procedure for managing and monitoring the performance of contractors, as discussed in ESS2, paragraph 32 and GN 32.1

Community workers

Where community workers will be involved in the project, this section sets out details of the terms and conditions of work and identifies measures to check that community labor is provided on a voluntary basis. It also provides details of the type of agreements that are required and how they will be documented. See GN 34.4.

This section sets out details of the grievance mechanism for community workers and the roles and responsibilities for monitoring such workers. See ESS2, paragraphs 36 and 37.

Primary supply workers

Where a significant risk of child or forced labor or serious safety issues in relation to primary suppliers has been identified, this section sets out the procedure for monitoring and reporting on primary supply workers.

S. No.	Training Recipients	Mode of Training	Environmental and Social Aspects to be covered in training modules	Training Conducting Agency
(Before	Start of Construction Work b	y ESMU)		
One day	1			
1	Staff of ESMU and CMU	Lecture Session, presentation & discussion	World Bank's Environment and Social Management Framework	Environment Specialist, ESMU
2	Staff of ESMU and CMU	Lecture Session, presentation & discussion	Legal requirements of the project, ESCP, etc.	Environment Specialist, ESMU
3	Staff of ESMU and CMU	Lecture Session, presentation & discussion	Specific Environment and Social Management Plan and ESCP	Environment Specialist, ESMU
(Before	Start of Construction Work)			
Day-1 (9	Session-I)			
1	Staff of ESMU, staff of PMC, Engineering Staff of Contractor and Collaborating Government Agencies	Lecture Sessions, Presentation and discussion	Overall generic Environment Issues, Regulations & Statuary requirements and Mitigation Measures, ESCP	PMC
2	Staff of ESMU, staff of PMC, Engineering Staff of Contractor and Collaborating Government Agencies.		Institutional Set Up, Role and Responsibility of Stake Holders and Contractual obligations	PMC
Day-1 (9	Session-II)			
4	Staff of ESMU, staff of PMC, Engineering Staff of Contractor and Collaborating Government Agencies.		Biodiversity Management; Concept, scopes and measures in the project	РМС
Dav-2 (S	Session-I)			
1	Staff of ESMU, staff of PMC, Engineering Staff of Contractor and other Concerned Agencies.	Lectures; Demonstration sessions	Project related Project related environmental issues and mitigation measures	РМС
2	Staff of ESMU (Nodal Level), staff of PMC, Engineering Staff of Contractor.	Group Discussions and action plan for the project	Environmentally Sound Construction Management & Environmentally, Sustainable operations of Water Supply Development	
Day-2 (9	Session-II)	1		1
3	Staff of ESMU staff of PMC, Engineering Staff of contractor.	Lectures; Group Discussions	Supervision and Monitoring, Reporting Formats	РМС
4	Staff of ESMU, staff of PMC, Engineering Staff of Contractor and		Occupational Health and Safety Community Health and Safety	РМС

ANNEX 6: Training Module

S. No.	Training Recipients	Mode of Training	Environmental and Social Aspects to be covered in training modules	Training Conducting Agency
	Start of Construction Work b	y ESMU)		
One day				
	Collaborating Government Agencies.			
Module	for Training During Construc	tion (Immediately after	Commencement of Construction	activities)
Day-1	1	1		
1	Staff of ESMU involved in the project, staff of PMC, involved in construction, contractor	Lecture Sessions, Presentation & Workshops	Implementation of Environment Management Plan, Environment friendly Construction Methodology and Workers Safety during Construction	РМС
2	Staff of ESMU involved in the project, staff of PMC, involved in construction, contractor	Lecture Sessions, Workshops & Presentation		РМС
Day-2		-	-	
5	Staff of ESMU staff of PMC, Engineering Staff of contractor.	Lectures;	Occupational and Community Health and Safety; Introduction, Scope and management measures	РМС
6	Staff of ESMU staff of PMC, Engineering Staff of contractor.	Lectures;	Stake holder's engagement procedures, Grievance redressal mechanism	РМС
	for Training during Construct	ion		
One day	/	i	1	1
1	ESMU, Staff of PMC, All Staff of contractor		Environment friendly Construction Methodology and Workers Safety	РМС
2	ESMU, Staff of PMC, All Staff of contractor.	Practical on Site	Traffic and Safety Management during construction; Safety Practices	РМС
	for Training before Contracto	or Demobilization		
One day				
1	ESMU Staff, Staff of PMC, Engineering Staff of Contractor.	Lecture, Presentation Sessions	Restoration of Site	РМС
2	ESMU Staff, Staff of PMC, Engineering Staff of Contractor.	Lecture Sessions, Presentation, Workshop and lesson learned	Reporting Formats for Restoration	РМС
After Co	onstruction before Start of Mo	onitoring		·
One day	/	1		
1	ESMU	Lecture Sessions, Presentation and Workshop	Environment Monitoring	РМС
2	ESMU	Lecture Sessions, Presentation, Workshop	Reporting Formats	РМС

ANNEX 7: Sample GRM Form

Grievance Form: Punjab Urban Governance and water Supply Improvement Programme					
Grievance reference number	(to be completed	by Project):			
Contact details	Name (s):				
(may be submitted anonymously)	Address:				
	Telephone:				
	Email:				
How would you prefer to be contacted (check one)	By mail/post □	: Ву	phone:	By email	
Preferred language	🗆 Hindi/Punja	abi		English	
Provide details of your grieva where it happened, how mai					
What is your suggested resol would like PMIDC, MC, PIU o					
How have you submitted this form to the project?	Website		Email	By hand	
	In person	By t	elephone	Other (specify)	
Who filled out this form (If not the person named above)?	Name and conta	ct details:			
Signature					
Name of PIU official assigned responsibility					
Resolved or referred to GRC1?		□ Referred	If referred,	date:	
Resolved referred to GRC2?		□ Referred	If referred, date:		
	Сог	npletion	·		
Final resolution (briefly describe)				-	
	Short des	cription	Accepted ? (Y/N)	Acknowledgement signature	
1 st proposed solution					
2 nd proposed solution					
3 rd proposed solution					

Grievance Recording And Management

he for	e format for documenting community grievances and an example case is shown below:						
No.	Name of Complainant and Communicatio n Tool Used	Date and Time of Report	Content and Scope of Grievance	Follow-up and Communicatio n with Complainant	Party conducting Follow-up		Grievance Status (resolved or not)
1.	Mr/Ms through SMS number 0	2020 at	caused the roads to be wet and	soil from the roadside with proper equipment		2020	Resolved and informed to the reporter
2.							
3.							
4.							
5.							
6.							
7.							
8.							
9.							
10.							

ANNEX 8: Consultation Details, Stakeholders Attendance Sheets, MoM & Photographs

Outcomes of Consultation and Integration into Project Design

Sl. No.	Date and Location	Questions Discussed	People's suggestion
1	Venue-Manna Singh	1.Opinion overhead tank	1. Concerns: Interrupted water supply
		being constructed in their	Suggested measures: repair old OHSR before
	2020, Time 2:00 PM	locality	initiation of construction of new Storage tanks,
		 Consent about the civil construction being under taken in the vicinity Impact on their day to day work routine from digging and construction Any reservations about construction activity in their neighbourhood Problems foreseen due to such construction activities including civil work, influx of labour and their activities at the project sites. Their expectations from the 	 Concerns: Safety of OHSR is an issue Suggested measures: Boundary wall surrounding the OHSR should be made, Concerns: environmental and safety measures Suggested measures: Safety Measures need to be adopted Concerns: Need for greenery near OHSRs Suggested measures:: Plantation of trees around the OHSRs
2	Nehru Rose Garden Date:18/02/2020 Time 3:00PM Number of Participants -8	project 1.Opinion overhead tank being constructed in their locality 2. Consent about the civil construction being under taken in the vicinity 3.Impact on their day to day work routine from digging and construction 4.Any reservations about construction activity in their neighbourhood 5.Problems foreseen due to	 Concerns: Water supply timing needs to be ensured Suggested measures: 24x7 supply would be required. Concerns: Safety of OHSR is required Suggested measures: boundary walls need to be erected around OHSR for safety of the water reservoir. Concerns: Awareness about the OHSR Suggested measures: Slogans regarding water conservation and save water on the boundary walls should be written Concerns: Green cover around the OHSR Suggested measures: should be covered with trees. Concerns: Water supply pressure need to be adequate

Sl. No.	Date and Location	Questions Discussed	People's suggestion
		7.Their expectations from the project	be appropriate
3	Gyaspura ward 31, Date 20-02-2020, Time: 12:00 PM Number of Participants: 14	 1.Opinion overhead tank being constructed in their locality 2. Consent about the civil construction being under taken in the vicinity 3.Impact on their day to day work routine from digging and construction 4.Any reservations about construction activity in their neighbourhood 5.Problems foreseen due to such construction activities 6. Scale of activities including civil work, influx of labour and their activities at the project sites. 7.Their expectations from the project 	reassessed <u>Suggested measures</u> : Alternate location to be checked and evaluated before undertaking construction. 11. Concerns: Daily work routine gets hampered during process of construction. <u>Suggested measures</u> : Maximum care needs to be taken to minimize disruption 12. Concerns: Greenery will be lost <u>Suggested measures</u> : Plantation needs to be done around the OHSR 13. Concerns: Security measures need to be in place <u>Suggested measures</u> : security measures will be taken care of. 14. Concerns: Alternate Water supply needs to be ensured <u>Suggested measures</u> : existing tube-well supply should not be disrupted (remain as back up).
4	M Block Park Date 19/02/2020, Time: 11:00 AM Number of Participants-6	being constructed in their	not appropriate for construction of OHSR. <u>Suggested measures</u> : Participants raised objection against the construction. 19. Concerns: poor condition of existing water tanks <u>Suggested measures</u> : Old one should be demolished and alternate location for new OHSR

Sl. No.	Date and Location	Questions Discussed	People's suggestion
		neighbourhood	
		5.Problems foreseen due to such construction activities	
		6. Scale of activities including civil work, influx of labour and their activities at the project sites.	
		7.Their expectations from the project	
	Dairy Complex Tajpur Road, B Block, Date 19/02/2020, Time: 5:00 PM Number of Participants-14	 1.Opinion overhead tank being constructed in their locality 2. Consent about the civil construction being under taken in the vicinity 3.Impact on their day to day work routine from digging and construction 4.Any reservations about construction activity in their neighbourhood 5.Problems foreseen due to such construction activities 6. Scale of activities including civil work, influx of labour and their activities at the project sites. 7.Their expectations from the project 	 line between Tajpur Road & Tibba Road which can impact the drinking water supply, <u>Suggested measures</u> : precautions to be taken so that the water doesn't get contaminated 21. Concerns: Greenery will be lost due to construction <u>Suggested measures</u>: plantation be done in the area 22. Concerns: water scarcity <u>Suggested measures</u> : Separate OHSRs should be constructed in 3 the different blocks of the Dairy complex
	NKH Park, Near Cheema Chowk, ward no. Date 22/02/2020 Time: 11:00 AM, Number of Participants-7	 1.Opinion overhead tank being constructed in their locality 2. Consent about the civil construction being under taken in the vicinity 3.Impact on their day to day work routine from digging and construction 4.Any reservations about construction activity in their neighbourhood 	construction it should be confirmed if the land of NKH Park Cheema Chowk, belongs to Improvement Trust or MCL <u>Suggested measures</u> : only after clarity and due approval should the OHSR be constructed 24. Concerns: tampering of pipeline takes place <u>Suggested measures</u> : OHSR body should made up of steel so that there can be no tampering 25. Concerns: damaged, inaccessible

Sl. No.	Date and Location	Questions Discussed	People's suggestion
		5.Problems foreseen due to such construction activities 6. Scale of activities including civil work, influx of labour and their activities at the project sites. 7.Their expectations from the project	 reconstructed at the earliest 26. Concerns: Digging in the residential/ commercial areas <u>Suggested measures</u>: should be done during night hours , so that the traffic should not be inconvenienced 27. Concerns: Beautification of the area
7	Income Tax Department land, opposite government Polytechnic college for girls, Date :21/02/2020, Time: 9:00 AM, Number of Participants-6	 1.Opinion overhead tank being constructed in their locality 2. Consent about the civil construction being under taken in the vicinity 3.Impact on their day to day work routine from digging and construction 4.Any reservations about construction activity in their neighbourhood 5.Problems foreseen due to such construction activities 6. Scale of activities including civil work, influx of labour and their activities at the project sites. 7.Their expectations from the project 	 29. Concern: Greenery around the OHSR <u>Suggested measures</u>: Around the OHSR beautification and plantation should be done; during OHSR construction & for water supply people from locality be given employment 30. Concerns: Inconvenience during construction phase <u>Suggested measures</u>: convenience of residents be taken into consideration during construction & laying of pipelines 31. Concerns: Broken/ damaged roads during construction <u>Suggested measures</u>: After construction work roads should be reconstructed at the earliest
8	New National Colony, Date :18/02/2020, Time: 11:00 AM, Number of Participants-8	taken in the vicinity	several houses around the proposed site <u>Suggested measures</u> : so during OHSR construction precautions need to be taken 33. Concerns: Safety requirements <u>Suggested measures</u> : OHSR should be surrounded by a boundary wall

Sl. No.	Date and Location	Questions Discussed	People's suggestion
		 4.Any reservations about construction activity in their neighbourhood 5.Problems foreseen due to such construction activities 	
		6. Scale of activities including civil work, influx of labour and their activities at the project sites.	
		7.Their expectations from the project	

Details of Consultation at Amritsar

S. No	Site of Amritsar OHSRs		
1	Taj Palace ward no 40 Date-21/02/2020, Time 11:00 AM, Paticipants-42		
2	Pind Khankot Sardanawalan ward No 32 Date-21/02/2020, Time 1:00 PM, Participants-29		
3	Ward no 54, Pipli Saheb Gurudwara, Date-21/02/2020, Time 3:00 PM, Participants-28		
4	Ward No 8, Basant Avenue, Basant Park, Date-22/02/2020, Time 3:00 PM, Participants-26		
5	Gurnam Nagar Ward no 36 Date-24/02/2020, Time 10:00 AM, Participants-30		

Table : Outcomes of Consultation and Integration into Project Design

No. 1 1.Opinion about 34. Concerns- appropriate here	
1 1.Opinion about 34. Concerns- appropriate h	
Taj Palace ward no 40 Date- 21/02/2020, Time 11:00 AM, Paticipants-42overhead tank being constructed in their locality 2. Discussion about the civil construction being under taken in the vicinity 3.Impact on their day to digging and construction 4.Any reservations about the construction activity in their neighbourhoodmaintain the flow of water Suggested measures: Greater Heigh Suggested measures: Availability & t Suggested measures: Availability of in the areaTaj Palace ward no 40 Date- 21/02/2020, Time 11:00 AM, Paticipants-42Impact on their day to day work routine from digging and construction 4.Any reservations about the construction activity in their neighbourhoodSuggested measures: safety should 37.S.Problems foreseen due to such constructionSuggested measures: plantation of to OHSR	it iming of water 24x 7 water supply be ensured if greenery

SI. No.	Date and Location	Questions Discussed	People's suggestion
		activities 6.Scale of activities including civil work, influx of labour and their activities at the project sites. 7.Their expectations from the project	
2	Pind Khankot Sardanawalan ward No 32 Date- 21/02/2020, Time 1:00 PM, Participants-29	2. Consent about the civil construction being under taken in the vicinity 3.Impact on their day to day work routine from digging and construction 4.Any reservations about the construction activity in their neighbourhood	 Suggested measures: install OHSRs also at other locations 39. Concerns: Quality of water Suggested measures: ensure good quality of water 40. Concerns: Tampering of OHSR Suggested measures: security at the OHSR site 41. Concerns: water pressure need to be adequate Suggested measures: Height of OHSR to be proper.
3		2. Consent about the civil construction being under taken in your vicinity	 Concerns: water quality is poor Suggested measures: Good water quality Concerns: debris from vehicles used in construction Suggested measures: Vehicles used for carrying construction materials should be covered. Concerns: Emergency Measures: provision of extra motors for emergency.

SI.	Date and Location	Questions Discussed	People's suggestion
No.		 5.Problems foreseen due to such construction activities 6.Scale of activities including civil work, influx of labour and their activities at the project sites. 7.Their expectations from the project 	
4	Ward No 8, Basant Avenue, Basant Park, Date- 22/02/2020, Time 3:00 PM, Participants-26	construction being under taken in your vicinity 3.Impact on their day to day work routine about digging and construction	people of the area visit, Suggested measures: alternate location at Government Medical College, nearby Basant Park for OHSR construction